Open Geospatial Consortium

Date: 2012-01-25

Reference number of this document: OGC 11-072r2

Category: OGC® Public Engineering Report

Editors: Wenny Rahayu, Torab Torabi, Andrew Taylor-Harris, and Florian Puersch

OGC® OWS-8 Aviation – Weather Information Exchange Model (WXXM) Engineering Report

Copyright © 2012 Open Geospatial Consortium To obtain additional rights of use, visit http://www.opengeospatial.org/legal/.

Warning

This document is not an OGC Standard. This document is an OGC Public Engineering Report created as a deliverable in an OGC Interoperability Initiative and is not an official position of the OGC membership. It is distributed for review and comment. It is subject to change without notice and may not be referred to as an OGC Standard. Further, any OGC Engineering Report should not be referenced as required or mandatory technology in procurements.

Document type: OpenGIS® Engineering Report

Document subtype: NA

Document stage: Approved for public release

Document language: English

Preface

This document is a deliverable for the OGC Web Services 8 (OWS-8) testbed activity. OWS testbeds are part of OGC's Interoperability Program, a global, hands-on and collaborative prototyping program designed to rapidly develop, test and deliver proven candidate standards or revisions to existing standards into OGC's Standards Program, where they are formalized for public release. In OGC's Interoperability Initiatives, international teams of technology providers work together to solve specific geoprocessing interoperability problems posed by the Initiative's sponsoring organizations. OGC Interoperability Initiatives include test beds, pilot projects, interoperability experiments and interoperability support services - all designed to encourage rapid development, testing, validation and adoption of OGC standards.

The OWS-8 sponsors are organizations seeking open standards for their interoperability requirements. After analyzing their requirements, the OGC Interoperability Team recommend to the sponsors that the content of the OWS-8 initiative be organized around the following threads:

- * Observation Fusion
- * Geosynchronization (Gsync)
- * Cross-Community Interoperability (CCI)
- * Aviation

More information about the OWS-8 testbed can be found at:

http://www.opengeospatial.org/standards/requests/74

OGC Document [11-139] "OWS-8 Summary Report" provides a summary of the OWS-8 testbed and is available for download:

https://portal.opengeospatial.org/files/?artifact_id=46176.

License Agreement

Permission is hereby granted by the Open Geospatial Consortium, Inc. ("Licensor"), free of charge and subject to the terms set forth below, to any person obtaining a copy of this Intellectual Property and any associated documentation, to deal in the Intellectual Property without restriction (except as set forth below), including without limitation the rights to implement, use, copy, modify, merge, publish, distribute, and/or sublicense copies of the Intellectual Property, and to permit persons to whom the Intellectual Property is furnished to do so, provided that all copyright notices on the intellectual property are retained intact and that each person to whom the Intellectual Property is furnished agrees to the terms of this Agreement.

If you modify the Intellectual Property, all copies of the modified Intellectual Property must include, in addition to the above copyright notice, a notice that the Intellectual Property includes modifications that have not been approved or adopted by LICENSOR.

THIS LICENSE IS A COPYRIGHT LICENSE ONLY, AND DOES NOT CONVEY ANY RIGHTS UNDER ANY PATENTS THAT MAY BE IN FORCE ANYWHERE IN THE WORLD.

THE INTELLECTUAL PROPERTY IS PROVIDED "AS IS", WITHOUT WARRANTY OF ANY KIND, EXPRESS OR IMPLIED, INCLUDING BUT NOT LIMITED TO THE WARRANTIES OF MERCHANTABILITY, FITNESS FOR A PARTICULAR PURPOSE, AND NONINFRINGEMENT OF THIRD PARTY RIGHTS. THE COPYRIGHT HOLDER OR HOLDERS INCLUDED IN THIS NOTICE DO NOT WARRANT THAT THE FUNCTIONS CONTAINED IN THE INTELLECTUAL PROPERTY WILL MEET YOUR REQUIREMENTS OR THAT THE OPERATION OF THE INTELLECTUAL PROPERTY WILL BE UNINTERRUPTED OR ERROR FREE. ANY USE OF THE INTELLECTUAL PROPERTY SHALL BE MADE ENTIRELY AT THE USER'S OWN RISK. IN NO EVENT SHALL THE COPYRIGHT HOLDER OR ANY CONTRIBUTOR OF INTELLECTUAL PROPERTY RIGHTS TO THE INTELLECTUAL PROPERTY BE LIABLE FOR ANY CLAIM, OR ANY DIRECT, SPECIAL, INDIRECT OR CONSEQUENTIAL DAMAGES, OR ANY DAMAGES WHATSOEVER RESULTING FROM ANY ALLEGED INFRINGEMENT OR ANY LOSS OF USE, DATA OR PROFITS, WHETHER IN AN ACTION OF CONTRACT, NEGLIGENCE OR UNDER ANY OTHER LEGAL THEORY, ARISING OUT OF OR IN CONNECTION WITH THE IMPLEMENTATION, USE, COMMERCIALIZATION OR PERFORMANCE OF THIS INTELLECTUAL PROPERTY.

This license is effective until terminated. You may terminate it at any time by destroying the Intellectual Property together with all copies in any form. The license will also terminate if you fail to comply with any term or condition of this Agreement. Except as provided in the following sentence, no such termination of this license shall require the termination of any third party end-user sublicense to the Intellectual Property which is in force as of the date of notice of such termination. In addition, should the Intellectual Property, or the operation of the Intellectual Property, infringe, or in LICENSOR's sole opinion be likely to infringe, any patent, copyright, trademark or other right of a third party, you agree that LICENSOR, in its sole discretion, may terminate this license without any compensation or liability to you, your licensees or any other party. You agree upon termination of any kind to destroy or cause to be destroyed the Intellectual Property together with all copies in any form, whether held by you or by any third party.

Except as contained in this notice, the name of LICENSOR or of any other holder of a copyright in all or part of the Intellectual Property shall not be used in advertising or otherwise to promote the sale, use or other dealings in this Intellectual Property without prior written authorization of LICENSOR or such copyright holder. LICENSOR is and shall at all times be the sole entity that may authorize you or any third party to use certification marks, trademarks or other special designations to indicate compliance with any LICENSOR standards or specifications.

This Agreement is governed by the laws of the Commonwealth of Massachusetts. The application to this Agreement of the United Nations Convention on Contracts for the International Sale of Goods is hereby expressly excluded. In the event any provision of this Agreement shall be deemed unenforceable, void or invalid, such provision shall be modified so as to make it valid and enforceable, and as so modified the entire Agreement shall remain in full force and effect. No decision, action or inaction by LICENSOR shall be construed to be a waiver of any rights or remedies available to it.

None of the Intellectual Property or underlying information or technology may be downloaded or otherwise exported or reexported in violation of U.S. export laws and regulations. In addition, you are responsible for complying with any local laws in your jurisdiction which may impact your right to import, export or use the Intellectual Property, and you represent that you have complied with any regulations or registration procedures required by applicable law to make this license enforceable.

Conte	nts	Page
1 Introd	duction	1
1.1	Scope	1
1.2	Document contributor contact points	1
1.3	Revision history	2
1.4	Future work	
1.5	Forward	2
2 Refer	rences	2
3 Term	s and definitions	3
4 Conv	entions	
4.1	Abbreviated terms	
4.2	UML notation	5
5 WXX	XM Assessment overview	5
5.1	Overview	
5.2	WXXM data in OWS-8	6
5.2.1		
5.2.2	Data from NCAR (contact: Aaron Braeckel)	7
6 WXX	XM 1.1.1 Architectural Overview	
6.1	WXXM Audit	
6.1.1	Overview	
6.1.2	6	
6.1.3	1 5	
6.1.3.1	Design Considerations	
6.1.3.2	Deployment Issues and Recommendations	
6.1.4		
6.1.4.1	Overview	
6.1.4.2	Specific Rules in Naming GML Schema objects	
6.1.4.3	General Issues	
6.1.4.4	Generic Weather Domain Issues	
6.1.4.5	Aviation Domain Issues	
6.1.5	WXXM Coverage Representation	
6.1.5.1	Introduction	
6.1.5.2	Comparison with OGC coverage model, GMLCOV	
6.1.5.3	Recommendation	
6.2	Unit of Measure (UOM)	23
6.2.1	Overview	23
6.2.1.1	Encoding Allignment	23
6.2.1.2	Deployment	25

6.2.1.3	Interoperability	25
6.2.2	Architectural Design Options for Distributed UOM	
6.2.2.1	Centralized Architecture	
6.2.2.2	De-Centralized Architecture	27
6.2.2.3	Local Copy Architecture	29
6.2.2.4	Local Transformation Architecture	
6.2.3	Deployment	32
6.2.3.1	Separation of semantic and physical layers	32
6.2.3.2	Data & Schema	
6.2.3.3	Transformation	34
6.2.3.4	Profiles	36
6.2.3.5	Implementation	36
6.2.4	Issues and recommendations	40
6.2.4.1	Comparison	40
6.2.4.2	Performance: what is desired, what is to be expected?	41
6.2.4.3	Local versus remote access	42
6.2.4.4	Version Management	42
6.2.4.5	Open vs. Secure	42
6.3	Coordinate Reference System (CRS)	43
6.3.1	Overview	43
6.3.2	Design Considerations	44
6.3.3	Deployment	44
6.3.4	Issues and Recommendations	45
6.4	Web Coverage Services (WCS)	45
6.4.1	Overview	46
6.4.2	Operations	46
6.4.2.1	GetCapabilities	47
6.4.2.2	DescribeCoverage	47
6.4.2.3	GetCoverage 2D	47
6.4.2.4	GetCoverage 3D	47
6.4.3	CSISS-GMU Deployment	48
6.4.3.1	WCS deployed operations	48
6.4.3.2	GetCapabilities	48
6.4.3.3	DescribeCoverage	49
6.4.3.4	GetCoverage	
6.4.4	Issues and Recommendation	49
6.4.5	Jacobs University rasdaman GmbH WCS & WCPS & WPS	
	Deployment	
6.4.5.1	By Scenario	
6.4.5.2	By Dataset	51
6.4.6	By Service	58

Figures

Figure 5: WXXM Schema Dependencies	
Figure 6: The WXXM Coverage structure	
Figure 7: The WXXM coverage hierarchy	
Figure 8: The GMLCOV Coverage structure	21
Figure 9: Centralized Architecture	26
Figure 10: Centralized Initialization	27
Figure 11: Centralized Sequence	27
Figure 12: De-Centralized Architecture	28
Figure 13: De-Centralized Initialization	28
Figure 14: De-Centralized Sequence	29
Figure 15: Local Copy Architecture	29
Figure 16: Local Copy Initialization	30
Figure 17: Local Copy Sequence	30
Figure 18: Local Transformation Architecture	31
Figure 19: Local Transformation Initialization	31
Figure 20: Local Transformation Sequence	32
Figure 21: Greater picture architecture	33
Figure 22: UOM in the Schema	34
Figure 23: UOM Transformation step by step	36
Figure 24: UOM Profiles	36
Figure 25: Process implementation	37
Figure 26: Web Implementation	40
Tables	
Table 1: WX Non Naming Conformance to GML	12

Table 2: Redundant Imports and Includes	13
Table 3: AVWX Domain GML Naming Non Conformance	16
Table 4: WXXM vs. GMLCOV coverage types	20
Table 5: Comparison of different UOM architectures	41

OGC® OWS-8 Aviation – WXXM Engineering Report

1 Introduction

1.1 Scope

This OGCTM document specifies the advancement of WXXM and Weather Concepts in the OWS-8 Aviation Thread. The focus is on investigating and demonstrating the applicability and suitability of WXXM in producing accurate, real-time aircraft weather radar data using OGCTM Web Coverage Services (WCS) to be used by meteorological applications and services supporting aviation. Such applications provide information which enhances safe and efficient tactical and pre-tactical decision making during planning and execution of a flight.

Attention is drawn to the possibility that some of the elements of this document may be the subject of patent rights. The Open Geospatial Consortium Inc. shall not be held responsible for identifying any or all such patent rights.

Recipients of this document are requested to submit, with their comments, notification of any relevant patent claims or other intellectual property rights of which they may be aware that might be infringed by any implementation of the standard set forth in this document, and to provide supporting documentation.

1.2 Document contributor contact points

All questions regarding this document should be directed to the editor or the contributors:

Name	Organization
Wenny Rahayu (Editor)	La Trobe University
Torab Torabi (Editor)	La Trobe University
Florian Puersch	La Trobe University
Andrew Taylor-Harris	Airservices Australia
Peter Baumann	Jacobs University Bremen, Rasdaman GmbH
David Burggraf	Galdos
Richard Martell	Galdos
Russ Gillespie	Northrop Grumman Corporation
Joe Marshall	Northrop Grumman Corporation

1.3	Revision	history
-----	----------	---------

Date	Release	Editor	Primary clauses modified	Description
2011-05-04	0.1.0	WR TT	All	Definition of initial document outline
2011-06-23	0.2.0	All	All	Combination of all subclauses of clause 6
	OGC 11-072			
2011-08-26	0.3.0 OGC 11-072r1	AT FP	6.1, 6.2	Update to reflect input from other participants as well as own development
2011-09-30	1.0 OGC 11-072r2	All	6	Update to reflect input from other participants as well as own development and implementation

1.4 Future work

This document version is subject to formal review. Therefore, it is envisaged that it will be modified later when all contributions are collated.

1.5 Forward

Attention is drawn to the possibility that some of the elements of this document may be the subject of patent rights. The Open Geospatial Consortium Inc. shall not be held responsible for identifying any or all such patent rights.

Recipients of this document are requested to submit, with their comments, notification of any relevant patent claims or other intellectual property rights of which they may be aware that might be infringed by any implementation of the standard set forth in this document, and to provide supporting documentation.

2 References

The following documents are referenced in this document. For dated references, subsequent amendments to, or revisions of, any of these publications do not apply. For undated references, the latest edition of the normative document referred to applies.

ISO 19115 (all parts), Geographic information – Metadata

ISO 19139, Geographic information - Metadata - XML schema implementation

ISO 19136:2007, Geographic information — Geography Markup Language (GML)

ISO 19123:2005, Geographic information — Schema for coverage geometry and functions

ISO/DIS 19142, Geographic information — Web Feature Service

ISO/DIS 19143, Geographic information – Filter Encoding

ISO/DIS 19156, Geographic information – Observations and Measurements

OGC 09-110r3, OGC® WCS (Web Coverage Service) 2.0 Interface Standard - Core

OGC 06-121r3, OGC® Web Service Common Standard

OGC 09-032, OpenGIS® OWS-6-SWE Event Architecture Engineering Report

OGC 09-050r1, OpenGIS® OWS-6-AIM Engineering Report

OGC 10-079, OWS-7 Aviation Architecture Engineering Report

OGC 10-131, OWS-7 Aviation AIXM Assessment Report

OGC 10-146r1. OGC® GML 3.2.1 Application Schema for Coverages, version 1.0.0

FAA/EATM. WXXM 1.1 Primer, draft version

Encoding Representative Weather Datasets

https://portal.opengeospatial.org/twiki/pub/OWS8/AviationWeather/WXXS-Compliance.doc

3 Terms and definitions

For the purposes of this report, the terms and definitions are defined in the OWS-6 Event Architecture Engineering Report (09-032) and the OWS-6 AIM Engineering Report (09-050r1).

4 Conventions

4.1 Abbreviated terms

AIM Aeronautical information Management

AIXM Aeronautical Information Exchange Model

API Application Programming Interface

EFB Electronic Flight Bag

ER Engineering Report

FE Filter Encoding

FES Filter Encoding Specification

FIR Flight Information Region

FL Flight Level

FPS Feature Portrayal Service

GML Geography Markup Language

HTTP HyperText Transport Protocol

ICAO International Civil Aviation Organization

ISO International Standardization Organization

METAR Metorological Aviation Report

NNEW NextGen Network Enabled Weather

NOTAM Notice to Airmen

OGC Open Geospatial Consortium

OWS OGC Web Services

OWS-8 OWS Testbed phase 8

O&M Observation & Measurement

SIGMET Significant Meteorological Information

SLD Styled Layer Descriptor

SOA Service Oriented Architecture

SWE Sensor Web Enablement

TAF Terminal Aerodrome Forecast

UCAR University Corporation for Atmospheric Research

UDP User Datagram Protocol

UML Unified Modelling Language

UOM Unit of Measure

VA Volcanic Ash

WCS Web Coverage Service

WFS Web Feature Service

WFS-T Web Feature Service –Transactional

WMS Web Mapping Service

WXXM Weather Information Exchange Model

XML Extensible Markup Language

4.2 UML notation

Most diagrams that appear in this standard are presented using the Unified Modeling Language (UML) static structure diagram, as described in Subclause 5.2 of [OGC 06-121r3].

5 WXXM Assessment overview

5.1 Overview

WXXM, the Weather Data Model, is a UML-based structural definition for the exchange of weather information, featuring an Aviation-specific layer. It was designed by EUROCONTROL, in partnership with NNEW.

WXXM is not a piece of software, nor does it have any function on its own. It defines a common vocabulary for exchanging weather information between organizations, but it does not inherently provide any sort of functionality to facilitate this exchange. It is, fundamentally, a set of guidelines for how to think about weather data.

The Weather Data Model is, in fact, a set of three-tiered data models, only one part of which is actually called WXXM: Weather Exchange Model. Together, the three models provide conceptual, structural, and physical representations of weather data:

- ☐ The Weather Conceptual Model (WXCM) provides a high-level, implementation-independent look at how weather data concepts are connected.
- ☐ The Weather Exchange Model (WXXM) provides a more logical and structural (if still implementation-independent) perspective of the same data, in more complete detail the interrelationships of every weather data concept are spelled out.
- ☐ The Weather Exchange Schema (WXXS) is a machine-generated, XML-formatted implementation of the Exchange Model a "physical" code version of it.

As it has become a commonly used, "generic" term, WXXM will be used in the following sections of this document, irrespective of which part of the model is being referred to.

The different layers of the WXXM model are represented in Figure 1 below:

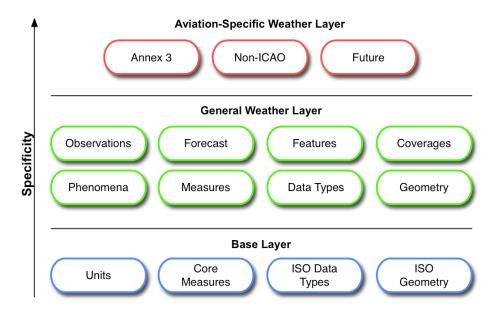


Figure 1: WXXM Model Layers

5.2 WXXM data in OWS-8

During OWS-8, the following data sets have been encoded which are relevant for WXXM:

5.2.1 Data from CSISS,GMU

- □ NOAA GOES Inflight Icing product
- □ NOAA GOES Fog/Low Clouds product

NOAA GOES Clear Air Turbulence product
NOAA GOES Volcanic Ash product
NOAA GOES Wind product
NOAA GOES Aviation products shown in Google Earth (last updated April 04, 2011):
 KML example 1: http://geobrain.laits.gmu.edu/ows8/kml/20110405wind/wind20110405.km
 KML example 2: http://geobrain.laits.gmu.edu/ows8/kml/wind.kml
Reference: http://www.star.nesdis.noaa.gov/smcd/opdb/aviation/
Introduction for WCS for NOAA GOES Wind products: http://geobrain.laits.gmu.edu/ows8/aviationWCS.html

5.2.2 Data from NCAR (contact: Aaron Braeckel)

Two files from the RUC weather model, which are available at http://www.ral.ucar.edu/staff/braeckel/ows8/ruc-model/.

This is generated on a CONUS geographic scale at roughly 20km resolution, where each file represents an entire forecast run. For example, the 1400 file was run at 1400 and generated an analysis of current conditions (can be considered a 0-hour forecast in some ways) as well as forecasts into the future. Therefore, these two files are representing different forecasts for the same actual time.

WXXM 1.1.1 Architectural Overview

6.1 **WXXM** Audit

The development and improvement of the WXXM 1.1.1 is by further analysis of the architecture and the WXXS exchange schema. The version for analysis in this test bed is WXXM Version 1.1.1.

6.1.1 Overview

The WXXM weather data model, as shown in Figure 2, is designed in three tiers. The base layer is based on weather concepts and supporting packages such as ISO 19100.

This layer has a hierarchical structure of data types, measurements, phenomena, observations and forecasts. The geospatial aspects of WXXM, the physical data model, and the WXXS exchange schema are catered for by use of Geographic Markup Language (GML). Conformance to the GML specification will allow compatibility and use of other standards such as AIXM. WXXM 1.1.1 has been developed using ISO 19136:2007 (GML 3.2.1).

Compliance of WXXM 1.1.1 to ISO 19136:2007 (GML 3.2.1) was approached by two processes, a manual scan and an automated scan. The manual scan involved a review of all schema objects and test conformance to GML. The Galdos® GML SDK performed the automatic scan and has a GML validation feature which checks criteria for compliance. Both scans uncovered no critical compliance issues.

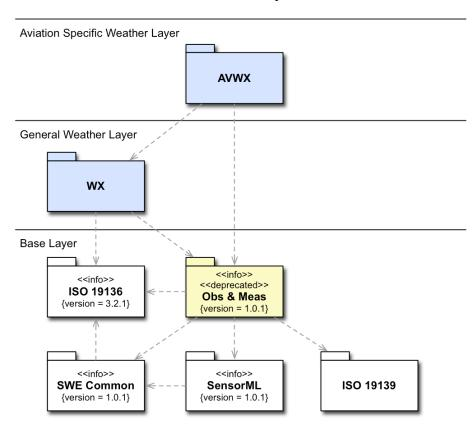


Figure 2: WXXM Weather Data Model

The high-level WXXS schema dependencies are illustrated in Figure 2: WXXM Weather Data Model. Only dependencies that span namespace boundaries (i.e., imports) are shown.

6.1.2 Design Considerations

The ISO 19136:2007 (GML 3.2.1) standard stipulates rules and recommendations regarding the construction of GML application schemas; these constraints are documented in the following clauses:

- (a) Clause 7.1: GML model and syntax
- (b) Clause 21: Rules for GML application schemas
- (c) Annex A.1: Abstract test suite for GML application schemas

6.1.3 Deployment

A team at La Trobe University Melbourne has carried out a mapping of Australian weather messages from a textual format into an XML representation to investigate the issues around the development of a collaborative decision support system, particularly the integration of information in the Aeronautical Information Exchange Model (AIXM) and the Weather Exchange Model (WXXM).

The Australian briefing system publishes ICAO Annex 3 weather messages to the Australian industry via many methods. The messages used for the work at La Trobe University were intercepted from the Aeronautical Fixed Telecommunications Network (AFTN). Message types include TAF, METAR, SPECI, TTF and AREA messages.

6.1.3.1 Design Considerations

An Interface Control Document (ICD) published for weather message dissemination in Australia defines the grammar for each message type. An XML schema was designed to correspond to the structure of the message grammars for each type in the ICD document with some inclusions. Message instances based on this schema were transformed by the use of XSLT. TAF messages were used as a test case. Figure 3 shows a snapshot of a WXXM conversion for an Australian TAF message.

The XSLT sheet contains the mapping structure from text into WXXM
No data loss tolerated (capture of AFTN header etc.)
Extensions to WXXM schema allowable

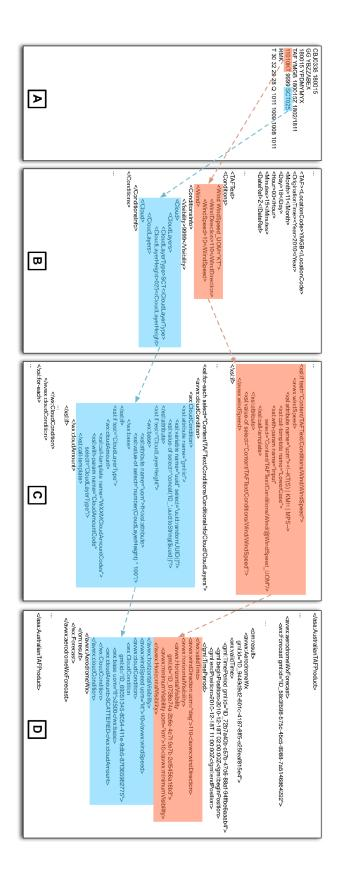


Figure 3 Mapping Process

6.1.3.2 Deployment Issues and Recommendations

6.1.3.2.1 Schema Extensions

information

Schema extension was required to capture the message grammars published for the Australian data.

Provisional TAF
 In Australia an aerodrome report can be deemed provisional if it is likely to be deficient in accuracy by virtue of its origination.

 Capture Australian textual descriptors describing cloud, weather and wind

6.1.3.2.2 Non ICAO forecast information

Australia publishes aerodrome forecasts which include forecasts as per ICAO Annex 3. Exploiting of the remark area (**RMK**) of the message, a 12-hour period projection for the temperature and QNH are included.

6.1.3.2.3 Enumeration Conflicts

Enumerations for Australian data are mapped to WXXM with a high level of correspondence. However, some groups of enumerations were in conflict or needed an extension for weather, cloud and turbulence information.

6.1.4 Issues and Recommendations

6.1.4.1 Overview

Issues and recommendations are classified under the following headings:

□ General Issues
 Issues that may impact more than one domain of the WXXM model.

 □ Generic Weather Domain Issues
 Issues relevant to the generic weather sub-domain of WXXM.

 □ Aviation Weather Domain Issues
 Issues relevant to the aviation sub-domain.

6.1.4.2 Specific Rules in Naming GML Schema objects

□ Object property rule – no object element (i.e. an element whose type ultimately derives from gml:AbstractGMLType) shall be a child of another object element

	UpperCamelCase naming convention for Object element names		
	UpperCamelCase naming convention for Complex Type names		
	lowerCamelCase naming convention for Property names		
	Type name suffix convention 'Type' should be at the end of Complex Type name		
	Abstract element naming conventions 'Abstract' should be at the beginning the		
	element name		
6.1.4.3	General Issues		
	No version information is provided for any schemas.		
	Resolution of relative XLink references. The xml:base attribute is not declared in any WXXS schema. A consequence of this is the resolution of relative XLink references, in particular those that are not same-document references. This may be problematic in cases such as when data is retrieved via WFS.		
	No object property rule violations were identified by the automated scan.		
6.1.4.4	Generic Weather Domain Issues		
	Abstract features in wxCoverage.xsd nominally can be instantiated: wx:AbstractCoverageDomain, wx:AbstractCoverage.		
	· -		

6.1.4.4.1 GML Naming Violations

Schema	Name	Amendment	<i>Vi</i> olation
wxPhenomBase.xsd	VerticallyBoundedPhen omenon	AbstractVerticallyBoun dedPhenomenon	Abstract Naming
wxCoverage.xsd	domainSetPropertyType	DomainSetPropertyTyp e	Complex Type
wxGeometry.xsd	geometryPropertyType	GeometryPropertyType	Complex Type

Table 1: WX Non Naming Conformance to GML

6.1.4.4.2 Spurious Imports and Includes

Table 2: Redundant Imports and Includes

Schema	Import/Include	Issue
wxForecast.xsd	Import	No dependency on swe.xsd (WXXS does not directly use any SWE elements at all)
units.xsd	Import	No dependency on gml.xsd
wxMeasures.xsd	Include	units.xsd already included by measures.xsd
wxDataTypes.xsd	Include	No dependency on wxPhenomBase.xsd
wxCoverage.xsd	Import	No dependency on cv.xsd
wxForecast.xsd	Include	No dependency on wxProcess.xsd
wxObservation	Include	No dependency on wxProcess.xsd

6.1.4.4.3 Disjoint Referencing

The wx:AbstractWxFeature may be related to any GML feature which may not be the intent. Nothing can substitute for wx:AbstractMeasure (measures.xsd): Speed, Percentage, Temperature, Distance, Angle, Luminance, Pressure all have corresponding subtypes but are not placed in a substitution group.

- ☐ WeatherPhenomenonPropertyType (wxPhenomBase) is defined using the GML property type pattern. However, wx: Weather Phenomenon does not represent a GML object but simple properties that can never be referenced in the usual manner (i.e. using a shorthand pointer¹). ☐ WeatherModifierPropertyType (wxDataTypes) is defined using the GML property type pattern. However, wx: WeatherModifier does not represent a GML
- object but simple properties that can never be referenced in the usual manner. ☐ AbstractMeasurePropertyType (measures.xsd²) is defined using the GML

property type pattern. However, wx: AbstractMeasure is not a GML object and can never be referenced in the usual manner.

¹ Alternative XPointer schemes might be used in some contexts.

² This also applies to all property types defined in measures.xsd and wxMeasures.xsd.

	wx:Forecast/relatedObservation may refer to <i>any</i> GML feature, which may not be desirable.
6.1.4.4	.4 Redundancies and General Issues
	Duplicated (anonymous) type definitions in wxForecast.xsdand in other WX schemas. Observations and Measurements 1.0 ³is deprecated. Consider upgrading to the current v2.0 release (OGC 10-025r1), which uses GML 3.2.1 so an "adapter" is not required.
	A circular dependency exists between the wxBase and wxPhenomBase schemas. While this is not a critical shortcoming, these are best avoided as they can pose complications for profilers.
	With this change, the (include) dependencies among the WX schemas are shown in Figure 4 Weather Domain Schema Dependencies.

³ om1:Observation has been renamed to om2:OM_Observation

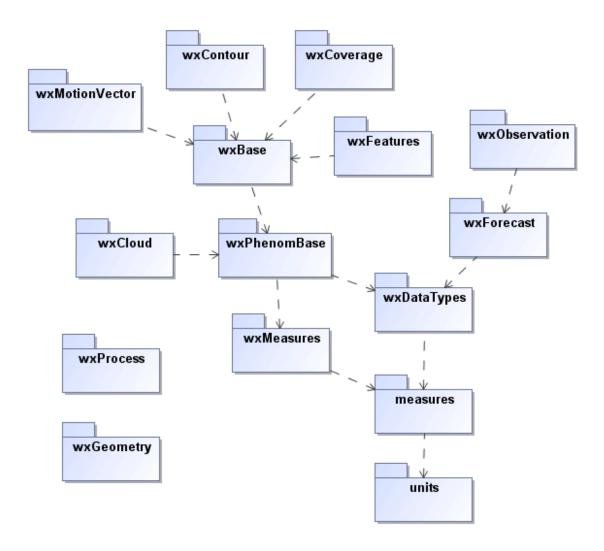


Figure 4 Weather Domain Schema Dependencies

6.1.4.5 Aviation Domain Issues

6.1.4.5.1 GML Naming Violations

Table 3: AVWX Domain GML Naming Non Conformance

Schema	Name4	Amendment5	Violation
avwxFeatures.xsd	runwayDesignator6	RunwayDesignator	Object Name
icaoAnnex3Base.xsd	TREND	Trend	Feature Type
icaoAerialReport.xsd	AIREP	Airep	Feature Type
icaoAerialReport.xsd	AMDAR	Amdar	Feature Type
icaoAerialReport.xsd	PIREP	Pirep	Feature Type
icaoAerialReport.xsd	UrgentPIREP	UrgentPirep	Feature Type
icaoAerialReport.xsd	MDCR	Mdcr	Feature Type
icaoSurfaceReport.xsd	METAR	Metar	Feature Type
icaoSurfaceReport.xsd	METARSpeci	MetarSpeci	Feature Type
icaoAreaReport.xsd	AIRMET	Airmet	Feature Type
icaoAreaReport.xsd	G-AIRMET	G-Airmet	Feature Type
icaoAreaReport.xsd	CCFP	Ccfp	Feature Type
icaoAreaReport.xsd	SIGMET	Sigmet	Feature Type
icaoAreaReport.xsd	G-SIGMET	G-Sigmet	Feature Type
icaoSurfaceForecastRep ort.xsd	TAF	Taf	Feature Type

6.1.4.5.2 Spurious Imports and Includes

Spurious import in avwx.xsd: there is no apparent dependency on swe.xsd in any AVWX schemas.
Spurious import of gml.xsd in avwxDataTypes.xsd.
Several spurious include dependencies appear. The actual schema dependencies are shown in the Figure 5 package diagram. Note the circular dependency involving the avwxAreaOfInterestWx, avwxPhenomVolcanic, and avwxFeatures schemas.

⁴ Expand the acronym if appropriate

⁵ Also update all related type definitions accordingly

 $^{^6\,} The\, Runway/runwayDesignator\, property\, has\, type\, xsd: string,\, not\, RunwayDesignatorPropertyType\, as\, one\, might\, expect.\, Should\, it?$

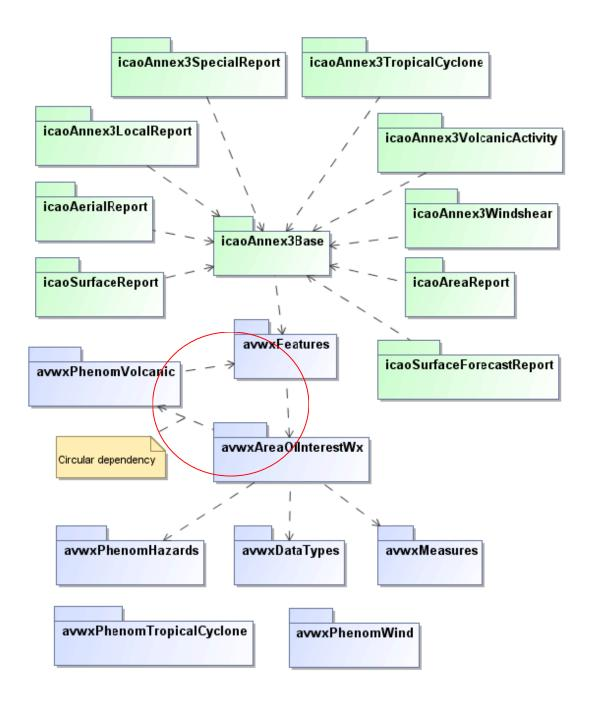


Figure 5: WXXM Schema Dependencies

6.1.4.5.3 Disjoint Referencing

☐ Incorrect reference identified for SpecialAirReport/reportedLocation (in icaoAnnex3SpecialReport.xsd). This property is a link reference of type gml:ReferenceType. However, the expected value (gml:targetElement) is gml:posList, which is not a GML object.

	Unfounded GML property types defined in avwxMeasures. The references are neither GML objects nor possess schema-determined identifiers.			
	Profligate use of an onymous property types in icaoAnnex 3 Volcanic Activity.xsd, icaoAnnex 3 Windshear.xsd, icaoAreaReport.xsd, icaoSurfaceForecastReport.xsd .			
	VolcanicActivity/volcano property (in avwxPhenomVolcanic.xsd) has an anonymous type definition that resembles avwx:VolcanoPropertyType.			
	VolcanicActivityReport (icaoAnnex3VolcanicActivity.xsd) makes no use of the schema components in avwxPhenomVolcanic.xsd.			
6.1.4.5.	6.1.4.5.4 Redundancies and General Issues			
	The element declaration "isDefinedFor" (in avwxAreaOfinterestWx.xsd) has an anonymous type definition that is not consistent with the Schematron assertions.			
	Redundant name property in avwx:TropicalCyclone ⁷ . The type inherits gml:name $(0*)$ from gml:AbstractGMLType.			
	$Tropical Cyclone Advisory/number\ property\ (icao Annex 3 Tropical Cyclone)\ allows\ negative\ integers.$			
	Redundant description property on VolcanicActivityType in avwxPhenomVolcanic.xsd. The type inherits gml:description from			
	gml:AbstractGMLType.			

6.1.5.1 Introduction

WXXM extensively uses coverages. These are defined in the WXXM WX_Coverage package as one possible implementation of the ISO 19123 coverage model.

18

⁷ This also applies to the following types defined in avwxFeatures.xsd: MeteorologicalWatchOfficeType, AirspaceType, AerodromeType, SeaType, VolcanoType, VolcanicAshAdvisoryCentreType, and TropicalCycloneAdvisoryCentreType.

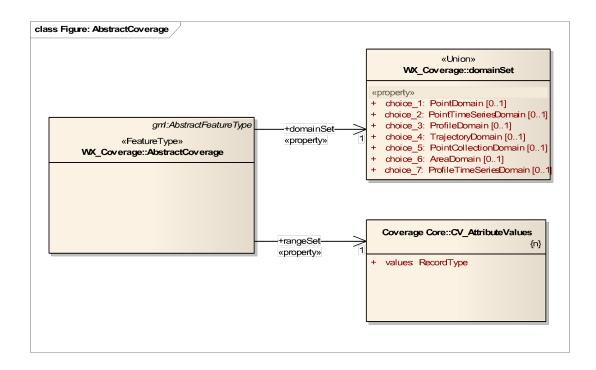


Figure 6: The WXXM Coverage structure

Figure 6 shows the concrete (instantiable) coverage types defined in WXXM.

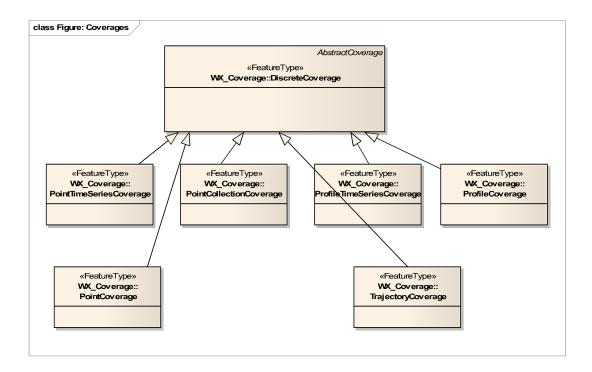


Figure 7: The WXXM coverage hierarchy

With the WXXM coverage hierarchy shown in Figure 7, it appears that it doesn't align closely with the ISO 19123 definitions. For example, the WXXM PointCoverage corresponds to the ISO 9123 CV_DiscretePointCoverage; WXXM ProfileTimeSeries does not have a correspondence in ISO 19123; etc.

The Northrop Grumman Technical Paper suggests that "the main issue in dealing with the above types of data has been that the ISO coverage model specifically restricts coverages to 4D (1-3 spatial dimensions and 0-1 time dimension)". This report is specifically focused in scope on dealing with the two data types (i.e. Forecast model runs and Radar data) and encoding them into an ISO 19123:2005 compliant coverage. The position postulated by the weather community, referred to in Annex B: OWS-8 section 4.5.2.3.2 is that if additional dimensions are required in order to record this information, the resulting artifact would be non-compliant with the ISO 19123:2005 coverage model.

Here again the question is that of domain versus range. The ISO 19123:2005 specification limits the domain (collection of direct positions) to the four spatial-temporal dimensions as previously noted.

On a side note, there seem to be some copy-and-paste errors resulting from copying and modifying GML schema code. For example, DiscreteCoverage (wxCoverage.xsd) is documented as "This element serves as the head of a substitution group which may contain any discrete coverage whose type is derived from gml:DiscreteCoverageType" whereas this element certainly is not meant to be in the gml namespace.

6.1.5.2 Comparison with OGC coverage model, GMLCOV

Both WXXM and GMLCOV share the notion of a coverage consisting of domain and range. Further, the approach of sub-typing an abstract coverage into instantiatable concrete coverage types is common to both. The coverage types provided by WXXM and GMLCOV are compared in Table 4. Note that this does not mean schema compatibility, rather this inspects informational contents.

WXXM	GMLCOV
PointTimeSeriesCoverage	Special case of MultiCurveCoverage
PointCollectionCoverage	Special case of MultiPointCoverage
ProfileTimeSeriesCoverage	Some grid coverage type?
ProfileCoverage	Some grid coverage type?

Table 4: WXXM vs. GMLCOV coverage types

PointCoverage	MultiPointCoverage
TrajectoryCoverage	MultiCurveCoverage
No correspondence	RectifiedGridCoverage
No correspondence	ReferenceableGridCoverage
No correspondence	GridCoverage (Deprecated)

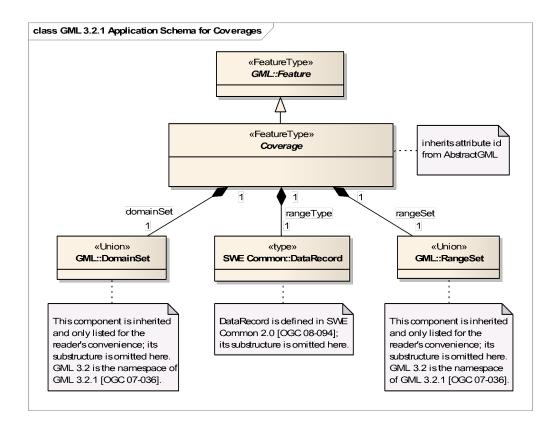


Figure 8: The GMLCOV Coverage structure

The major differences between the two models can be summarized as:

- □ WXXM coverages do not have a range type definition like GMLCOV. This element has been added to provide comprehensive information about the range ("pixel") data structures. Hence, the WXXM coverage is informationally incomplete.
- The domain model is very specific; it will not translate nor embed into a general coverage model. It is stated that "This element is based on the GML 3.2 version, with the exception that it has been extended to allow for a combined

	spatial/temporal domain (as per ISO 19123)". While GML already considers time, the new element actually is not compatible when disregarding the extra item added.
	Another example for incompatibility is the special treatment of z coordinates codified into element names, rather than explicit semantics:
	<pre><element name="timePositionList" type="wx:TimePositionListType"></element> <element name="locationZ" type="gml:DirectPositionListType"></element> <element name="location" type="gml:DirectPositionType"></element></pre>
	This will lead to problems in the context of n-D coverages and CRS handling.
	The range set is modeled as a SWE Common DataRecord. This actually allows more than the set and sequence concepts of coverages, but also, for example, structs and arrays, as well as arbitrary nesting. As such, it transcends the idea of a coverage and is incompatible with GML and GMLCOV.
	In summary, the WXXM model is different from the OGC definition of coverages, as laid down in [OGC 10-146r1] and in the sequel abbreviated as GMLCOV, to the extent that it indeed is incompatible. In other words, implementations adhering to said OGC coverage definition will not be able to produce or consume WXXM coverages, and vice versa.
	On a side note, it is a common misconception that relying on ISO 19123 yields interoperable coverage definitions. ISO 19123, by its purpose and definition, establishes an abstract coverage model on which many diverging implementations can be based. To achieve concrete interoperability, one such concrete implementation model has to be chosen.
6.1.5.3	Recommendation
of coveration of	commended to base the WXXM coverage concept on the common OGC definition erages to achieve interoperability at the document and service level. Technically, cans replacing the coverage root WX_AbstractCoverage by GMLCOV::Abstract-age. Those coverage types not yet present in the (generic) OGC coverage model be introduced, in collaboration with the WCS.SWG. In principle, there are two services are the common OGC definition or the common OGC definitio
	Define an Application Profile specification (as has been done in the Earth Observation domain with EO-WCS).
	Write a Change Request to add further coverage types to GMLCOV.

The optimal approach, which may involve a combination of both, needs to be elaborated with the Web Coverage Service (WCS) Standards Working Group (WCS.SWG) and the

various stakeholder groups. According to EO-WCS experience, XML definitions can be conveniently crafted through a combination of XML Schema and Schematron.

Generally, it is strongly recommended to liaise with the WCS.SWG for coverage modeling, as the WCS.SWG is the central maintenance point for coverages in OGC. This ensures harmonization and interoperability across communities.

This should not constitute a devaluation of the work accomplished. On the contrary, the contributions made by WXXM are of great value in the further development of the concept of coverages for manifold practical use cases.

Consequences if not done:

WXXM uses the term "coverage" without compatibility to OGC coverage concept; this can lead to confusion in the target communities and, hence, is adverse to OGC's mission.
WXXM coverages cannot be used interchangeably with other coverages in OGC at the instance level.
WXXM coverages cannot be served through OGC conformant WCS services, plus further services like WCPS, EO-WCS, forthcoming WPS coverage processing application profile, and others in future.
In particular, WXXM cannot make use of the coverage encoding format extensions currently under development within OGC (ie, in OWS-8), as these are fitted into GMLCOV.

6.2 Unit of Measure (UOM)

6.2.1 Overview

We identify three categories of issues in relation to distributed Unit of Measure (UOM) namely the **encoding**, **deployment**, and **interoperability** of UOM. We define these groupings as part of the weather's group thoughts, discussions and incremental explorations on the issues surrounding distributed UOM in general. Each of these categories will be discussed in the following sections.

6.2.1.1 Encoding Allignment

The first issue is the encoding of the distributed UOM. This has been addressed in several earlier references. In principle, basic UOM is coded as an attribute of element/s, which referenced a global definition of the UOM. The referenced UOM can be either a predefined UOM (also known as base UOM or conventional UOM) and therefore it is already fully defined in the global dictionary, or is a new UOM.

The pre-defined UOM may be:
□ based on the International Systems of Units (SI), or other conventional /well-known systems for general geospatial domains.
□ based on the unit of measures defined in the underlying model of the application, e.g. Weather Exchange Model unit of measures for weather related applications.
New UOMs that are not specified in the pre-defined dictionary will have to be 'derived' from the existing pre-defined unit. The new UOM will be represented in a UOM repository together with the conversion/derivation method.
The standard representation of the UOM encoding remains an issue to be convened. The following section is a summary of the contributions of:
https://portal.opengeospatial.org/twiki/bin/view/OWS8/AviationWeatherWxxm#Harmonization http://metadata.ces.mil/mdr/ns/GSIP/uom http://metadata.ces.mil/mdr/ns/GSIP/uom/doc Luciad (Jeroen Dries) Eurocontrol (Eduard Porosnicu) MITRE Corporation (Paul A. Birkel) Jacobs University (Peter Baumann) NCAR (Aaron Braeckel)
Even though AIXM and WXXM are both based on GML all three use a different measure system. This has already been discussed with the WXXM group in 2010 and in OWS-7. It is widely agreed on that a unification of the measure systems would be preferable. Issues holding back the process are backward compatibility with AIXM 4.5 and uncertainty surrounding the ISO standard forming the basis for UCUM.
The following solutions were proposed:
\Box The use of (OASIS) code lists for the UOMs and schematron.
☐ An own namespace for gml:MeasureType.
☐ The use of UCUM wherever possible.
☐ Linkage between measures and code list.
☐ The use standard GML Dictionaries.

	To create a new complex type that is a <choice> between a gml:MeasureType and a metadata-type (to cater for values such as UNL or CEILING (in AIXM).</choice>
	Allow for authoritative and common unit and measure definitions from multiple authorities (UCUM, US National Weather Service, ICAO, Eurocontrol) plus their extension.
	Allow for distributed, formal definitions (e.g., GML unit dictionaries) that are preferably resolvable (i.e., http://ucum.org/uom/meter).
	Allow for non-numeric and mixed numeric and non-numeric types.
	Allow for "local" (new) definitions. This could perhaps be handled through local authorities.
6.2.1.2	Deployment
deploy deploy might	cond challenge is the deployment of the distributed UOM. The basic underlying ment approach is that UOMs are encoded in a UOM repository, registered, and ed as simple URL or web services, which are accessible by end-users. While this be suitable for pre-defined UOMs, which have clear authoritative ownership, there ed for a clearer guideline for the deployment of new UOMs that considers:
	the issue of management, validation, and registration processes of new UOM repositories (created and referenced by different research groups all around the world). There might be a need for a 'registration' method for a new UOM and a central registry, which hosts a global index of the location/URI of these new UOMs.
	the issue of embedding/exchanging a new UOM Dictionary together with the existing WXXM message that utilizes the new UOM versus referencing a 'registered' new UOM repository each time the new UOM is used in a WXXM message.
6.2.1.3	Interoperability
The	e third challenge is the interoperability of the distributed UOMs.
	For example, a user may submit a request/query which requires access to a number of UOM repositories. The idea is to have a mechanism for conversion from one UOM repository to another, depending on the context of the user (e.g. geographical location). This requires another set of services on top of the repositories that can convert or translate from one repository to another.
	In another example, a user may have a 'preferred' UOM profile, which requires him/her to view UOM in the preference that has been specified, regardless of the

source of the original UOM data provider. This will require a mechanism for conversion from multiple dictionaries to a uniform dictionary.

6.2.2 Architectural Design Options for Distributed UOM

In all cases, it is necessary to maintain a central repository (or a number of mirrored repositories) that contain the so-called base UOMs and conventional UOMs. Base UOMs and conventional UOMs are generally agreed on and widely used (e.g. SI-based UOM).

Every other, new UOM must be derived from a base UOM / multiple base UOMs. This derivation needs to be encapsulated into a remotely accessible method, such as a URL or web service. But the question arises as to where to store these new UOMs and their associated/relevant services.

6.2.2.1 Centralized Architecture

A new UOM is registered at one of the global repositories (which then is mirrored). This needs to be a defined process to ensure correctness.

The shareholder of the new UOM also needs to deliver web services to transform their new UOM into base UOM(s). See Figure 9 for the architecture, Figure 10 for the initialization sequence and Figure 11 for the data exchange sequence.

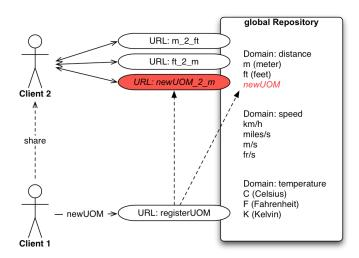


Figure 9: Centralized Architecture

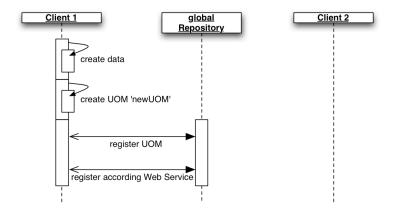


Figure 10: Centralized Initialization

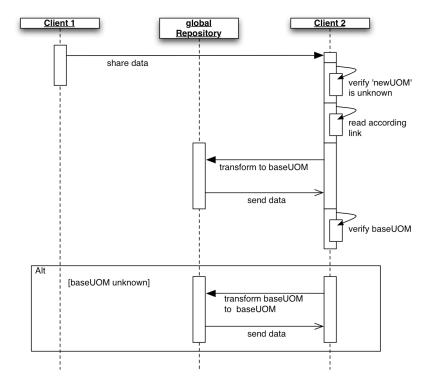


Figure 11: Centralized Sequence

6.2.2.2 De-Centralized Architecture

Participants can create their own repository. They "register" the new UOM and the associated services in the local repository.

If data is shared with another client, that client needs to access the participant's local repository for the conversion method. If the new UOM is derived from base UOM(s)

unknown to the receiver, it might become necessary to also access the central, global repository for transformation from base UOM to base UOM. See Figure 12 for the architecture, Figure 13 for the initialization sequence and Figure 14 for the data exchange sequence.

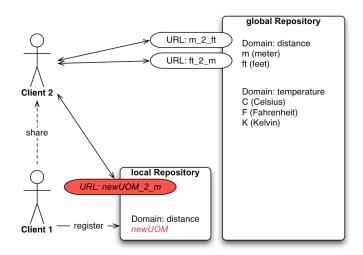


Figure 12: De-Centralized Architecture

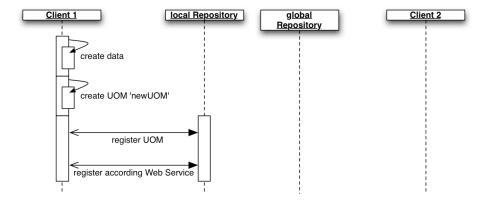


Figure 13: De-Centralized Initialization

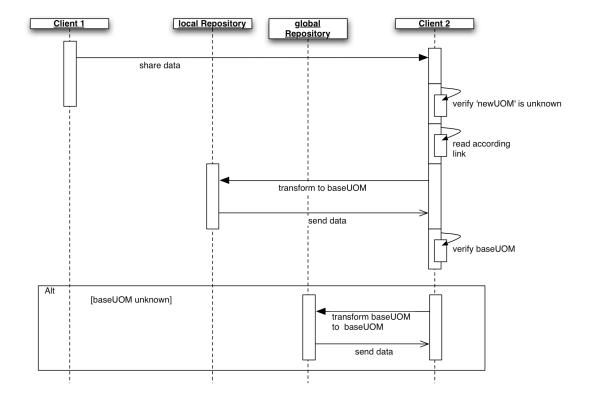


Figure 14: De-Centralized Sequence

6.2.2.3 Local Copy Architecture

This is a third option which minimizes network traffic. Instead of accessing a web service, the necessary translation functionality is downloaded into a local repository. Whenever the receiver needs to transform this particular UOM in the future, they can access it locally. See Figure 15 for the architecture, Figure 16 for the initialization sequence and Figure 17 for the data exchange sequence.

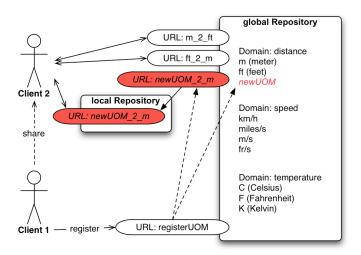


Figure 15: Local Copy Architecture

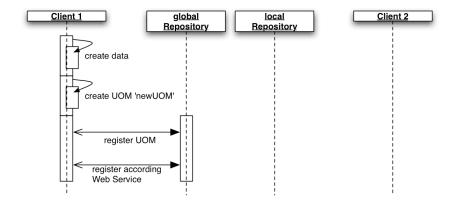


Figure 16: Local Copy Initialization

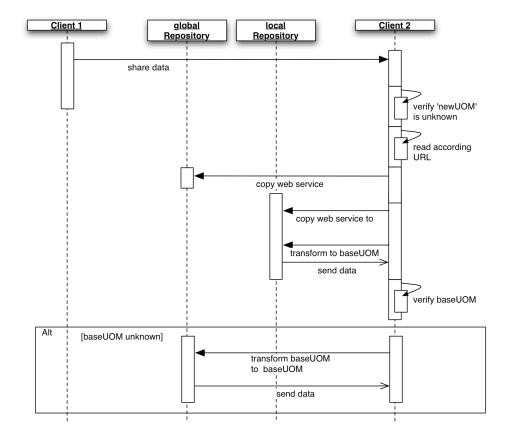


Figure 17: Local Copy Sequence

6.2.2.4 Local Transformation Architecture

In this design base, UOMs and conventional UOMs can be thought of as a standard. All transferred data must be encoded in those UOMs. This means the creator of a new UOM has to transform their data before sending it to a broader audience. This step is unnecessary if the sender can be sure that the receiver understands his new UOM (e.g. two research groups sharing information). See Figure 18 for the architecture, Figure 19 for the initialization sequence and Figure 20 for the data exchange sequence.

This approach renders it unnecessary to register and maintain new UOMs in a repository outside the creator's domain. It significantly reduces network traffic and allows for offline applications.

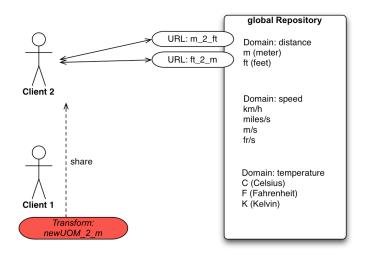


Figure 18: Local Transformation Architecture

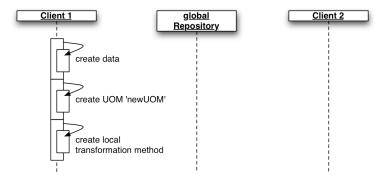


Figure 19: Local Transformation Initialization

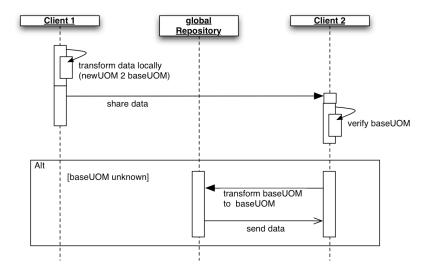


Figure 20: Local Transformation Sequence

6.2.3 Deployment

6.2.3.1 Separation of semantic and physical layers

The previous sections focused on the physical architectural design that will facilitate the conversion process in a distributed UOM rather than the representation of the distributed UOM itself (i.e. separation of the semantic and logical layers of the conversion process). It has been suggested to establish a 'semantic' or definition layer - separate from the physical deployment layer - which will address the re-use, interoperability and governance issues.

Our exploration takes one form, i.e. the GML dictionary as the encoding representation, simply because we can create scenarios/data sets based on our existing WXXM and AIXM data and explore the possibility of running experiments with the UOM in the data instance itself by following the given UOM GML schema. Other approaches such as UCUM are available as well. Having a generic definition in the semantic layer and then letting local sites deal with their own libraries/services will fit into the "local copy" architecture based on the Design Options as described in section 6.22.

It is necessary to cater for re-use and the potential to reduce governance and management overhead, as well semantic interoperability.

Figure 21 explores the architecture resulting from 'moving up' the logic/conversion into the definition (i.e. semantic) layer, separate from the services/physical layer. This will facilitate the 'local copy' approach, which is created through the forward cache technique of the centralized definition repository.

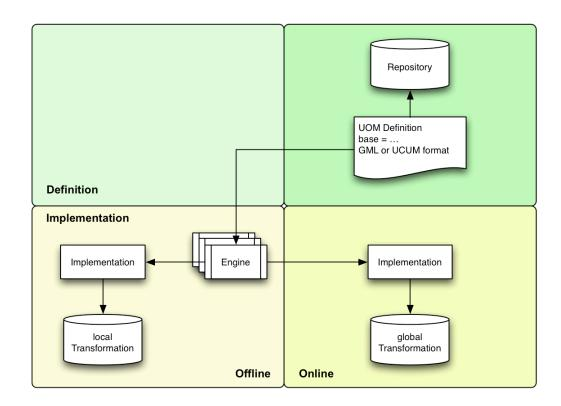


Figure 21: Greater picture architecture

6.2.3.2 Data & Schema

It is necessary to find the transformation corresponding to the currently evaluated value/UOM. Hence, every XML element which has a UOM attribute must either include its well-known (i.e. standard) name (e.g. m or ft) or the corresponding link to its transformation web service. Alternatively, one could think of a general link to the repository as an attribute of the root node. See the code listing below and Figure 22 for the schema implementation.

```
<asa:AustralianTAFProduct
   xsi:schemaLocation="http://www.airservicesaustralia.com.au
   C:/wxxm/AustralianProductsSchemas/AustralianTAFproduct.xsd"
   gml:id="ID_46c691d5-aa88-4ca6-9879-1e507f065b32"
   xmlns:uuid="xalan://java.util.UUID" xmlns:gco="http://www.isotc211.org/2005/gco"
   xmlns:gmd="http://www.isotc211.org/2005/gmd" xmlns:xlink="http://www.w3.org/1999/xlink"
   xmlns:wx="http://www.eurocontrol.int/wx/1.1" xmlns:xsi="http://www.w3.org/2001/XMLSchema-instance"
   xmlns:om="http://www.opengis.net/om/1.0/gml32" xmlns:fn="http://www.w3.org/2005/xpath-functions"
   xmlns:avwx="http://www.eurocontrol.int/avwx/1.1" xmlns:gml="http://www.opengis.net/gml/3.2"
   xmlns:asa="http://www.airservicesaustralia.com.au"
   xlink:href="urlToGeneralWebService">
 <avwx:rawText>
     TAF YMGB 180015Z 1802/1811
     11010KT 9999 SCT025
     RMK
     T 30 32 29 28 Q 1011 1009 1008 1011
</avwx:rawText>
  <avwx:aerodromeWxForecast>
   <wx:Forecast gml:id="ID_58c3f598-575c-45c5-8988-7a5146864292">
```

```
<om:samplingTime>
      <gml:TimePeriod gml:id="ID f3bdffee-a2c6-4d05-8097-e32943c1a5f8">
        <qml:beginPosition>2010-12-18T 02:00:00Z
        <gml:endPosition>2010-12-18T 11:00:00Z</gml:endPosition>
      </gml:TimePeriod>
     </om:samplingTime>
     <om:result>
      <avwx:AerodromeWx gml:id="ID_9449d9d2-601c-4187-8ff5-e25feaf815e4">
        <avwx:windDirection uom="deg">110</avwx:windDirection>
        <avwx:horizontalVisibility>
          <avwx:HorizontalVisibility gml:id="ID_0738e74a-2b6e-4e7f-9e7b-2cf5456a18b3">
           <avwx:minimumVisibility uom="urlToSpecificWebService">10</avwx:minimumVisibility>
          </avwx:HorizontalVisibility>
        </avwx:horizontalVisibility>
        <avwx:windSpeed uom="urlToSpecificWebService">10</avwx:windSpeed>
        <avwx:cloudCondition>
          <wx:CloudCondition gml:id="ID 69351345-8054-411e-9db5-87f365982775">
           <wx:base uom="urlToSpecificWebService">2500</wx:base>
           <wx:cloudAmount>SCATTERED</wx:cloudAmount>
          </wx:CloudCondition>
        </avwx:cloudCondition>
      </avwx:AerodromeWx>
     </om:result>
   </wx:Forecast>
 </avwx:aerodromeWxForecast>
</asa:AustralianTAFProduct>

☐ attributes

                                                           uom
                                        DistanceType
```

Figure 22: UOM in the Schema

6.2.3.3 Transformation

For performance reasons, it is necessary to be able to bypass a remote process and transform data locally. This needs to be decided by the interpreting application. An example of this process can be seen in Figure 23. Section 6.2.3.4 Profiles outlines a possible solution to determine whether a transformation is necessary, and whether it should be performed locally or remotely.

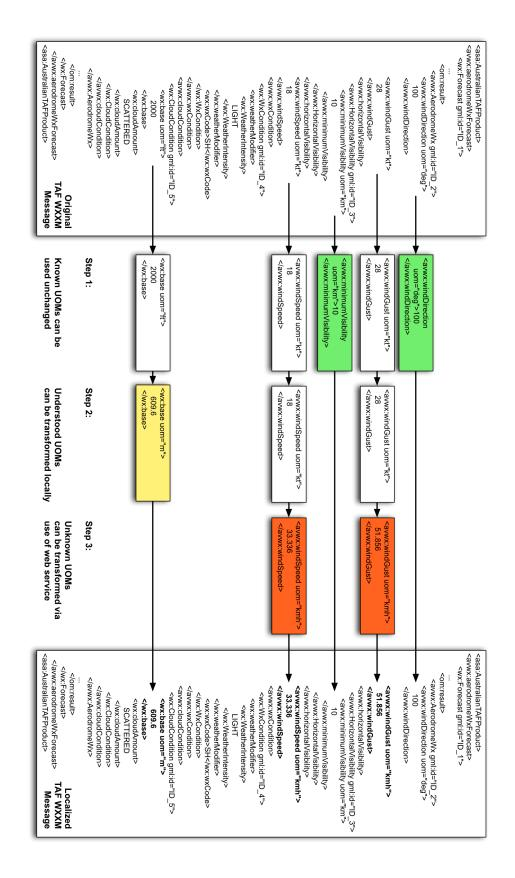


Figure 23: UOM Transformation step by step

6.2.3.4 Profiles

UOM Profiles could play a vital role in the area of distributed UOM and would allow the alignment of sender and receiver, which minimizes the number of necessary transformations. This can minimize calculation errors as well. Figure 24 visualizes this approach in the Local Transformation environment.

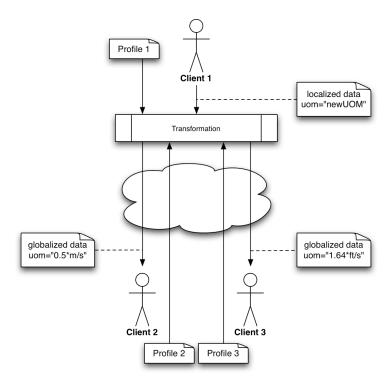


Figure 24: UOM Profiles

6.2.3.5 Implementation

The process implementation shown in Figure 25 caters for the challenges highlighted in the UOM section and applies the architecture shown in 6.2.3.1 Separation of semantic and physical layers. The main purpose is to separate the definition of new UOMs from its actual implementation. An application, here a Java Script web application facilitates the deployment of the process.

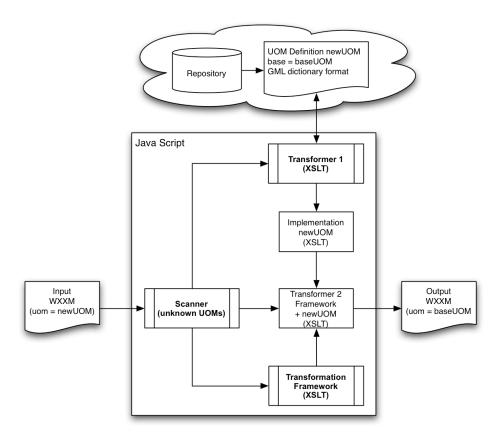


Figure 25: Process implementation

An *Input XML* file (here WXXM, see below) is scanned for unknown UOMs by a *Scanner Process*. This process refers to a profile outlining known UOMs. *Transformer 1* is only used in cases where unknown, new UOMs are found in the input file. If all UOMs used in the input file are known to the system, nothing happens and the output file is identical to the input file.

Should the *Scanner Process* detect unknown UOMs, it will follow the specified URL to read the definition of that unknown UOM from the remotely accessible repository (see below). This definition is implementation independent. Here, as explained previously, the GML dictionary was used to maintain consistency with the available data set for the experiment, however other methodologies, such as UCUM, would also be possible.

```
<gml:Dictionary gml:id="ID_1"</pre>
xmlns:gml="http://www.opengis.net/gml"
xmlns:xsi="http://www.w3.org/2001/XMLSchema-instance"
xsi:schemaLocation="http://www.opengis.net/gml ./gml.xsd">
   <gml:name/>
   <gml:dictionaryEntry>
     <gml:ConventionalUnit gml:id="newUOM">
          <gml:name>new UOM
          <gml:quantityType>distance</gml:quantityType>
          <gml:catalogSymbol>nU/gml:catalogSymbol>
          <gml:conversionToPreferredUnit uom="#ft">
               <gml:factor>0.42</gml:factor>
          </gml:conversionToPreferredUnit>
     </gml:ConventionalUnit>
   </gml:dictionaryEntry>
</gml:Dictionary>
```

It is now necessary to create an actual transformation implementation of the new UOM. In this example, XSLT is used to achieve this ($Transformer\ 1$, see below). $Transformer\ 1$ uses the UOM definition as input and creates an XSLT template for this specific UOM. The template will transform an element with a UOM attribute with the unknown UOM as its value. It incorporates the gml:factor information as well as the gml:conversionToPreferredUnit value. In a similar fashion, gml:formula with its up to four child nodes corresponding to y = (a + bx) / (c + dx) could be facilitated instead of the gml:factor.

```
<xsl:stylesheet version="2.0" xmlns:xsl="http://www.w3.org/1999/XSL/Transform"
xmlns:xs="http://www.w3.org/2001/XMLSchema" xmlns:fn="http://www.w3.org/2005/xpath-functions"
xmlns:gml="http://www.opengis.net/gml" >
   <xsl:output method="xml" version="1.0" encoding="UTF-8" indent="yes"/>
   <xsl:template match="/gml:Dictionary/gml:dictionaryEntry/gml:ConventionalUnit">
     <xsl:text disable-output-escaping="yes"><![CDATA[<xsl:template match="node()]@uom=']]></xsl:text>
     <xsl:value-of select="gml:catalogSymbol"/>
     <xsl:text disable-output-escaping="yes"><![CDATA[']">]]></xsl:text>
     <xsl:text disable-output-escaping="yes"><![CDATA[<xsl:variable name="factor" select="]]></xsl:text>
     <xsl:value-of select="gml:conversionToPreferredUnit/gml:factor"/>
     <xsl:text disable-output-escaping="yes"><![CDATA["/>]]></xsl:text>
     <xsl:text disable-output-escaping="yes"><![CDATA[<xsl:element name="{name()}">]]></xsl:text>
     <xsl:text disable-output-escaping="yes"><![CDATA[<xsl:attribute name="uom">]]></xsl:text>
     <xsl:value-of select="substring(gml:conversionToPreferredUnit/@uom,2)"/>
     <xsl:text disable-output-escaping="yes"><![CDATA[</xsl:attribute>]]></xsl:text>
     <xsl:text disable-output-escaping="yes"><![CDATA[<xsl:value-of select=". div $factor"/>]]></xsl:text>
     <xsl:text disable-output-escaping="yes"><![CDATA[</xsl:element>]]></xsl:text>
     <xsl:text disable-output-escaping="yes"><![CDATA[</xsl:template>]]></xsl:text>
   </xsl:template>
</xsl:stylesheet>
```

The resulting XSLT template is created as output (see below). This happens dynamically and as a result of the *UOM definition*.

</xsl:template>

Together with an *XSLT Framework* which only copies input to output (for all those known UOMs and elements without the UOM attribute) this forms *Transformer 2* (see *XSLT Framework* below).

```
<xsl:stylesheet version="2.0" xmlns:xsl="http://www.w3.org/1999/XSL/Transform"
xmlns:xs="http://www.w3.org/2001/XMLSchema" xmlns:fn="http://www.w3.org/2005/xpath-functions"
    xmlns:wx="http://www.eurocontrol.int/wx/1.1">
    <xsl:output method="xml" version="1.0" encoding="UTF-8" indent="yes"/>

    <xsl:template match="@*|node()">
        <xsl:copy>
        <xsl:apply-templates select="@*|node()"/>
        </xsl:template>
</xsl:stylesheet>
```

When applied to the original *Input WXXM* file, it transforms the new UOM to its base UOM while copying everything else to the output without change. The resulting *Output WXXM* looks like this:

A possible implementation of this process using Java Script and XSLT can be seen in Figure 26. Any valid XML data can be copied into the top text area and transformed to local standards as long as "*uom*" attributes provide the new UOM's definition via a URL. Flexible profiles will be added in a future implementation.

Unit of Measure eXchange demo

Transform

Figure 26: Web Implementation

6.2.4 Issues and recommendations

This section discusses the issues found and possible recommendations. It compares the different architectures, presents thoughts about performance and localization as well as the use of UOM profiles.

6.2.4.1 Comparison

Table 5 compares the different architectures discussed earlier.

Centralized and de-centralized architecture, for the most part, are mutually exclusive in their strengths and weaknesses. Both inflict increased network traffic and thereby reduce performance.

Local Copy inherits the shortcomings of the centralized approach but would perform better by reducing network traffic. It is important to keep in mind that reliability and security can only be achieved if updates are properly managed.

Local Transformation, on the other hand, outperforms the previous approaches in terms of network traffic and performance. However, as it restricts encoding to the known standard only, it lacks flexibility and support for the new UOM in the long term.

Centralized **De-Centralized Local Copy Local Transform** Network traffic + Registration process + Growing repository + Political issues + Availability + + + +8 +8 Reliability Security +9 + Performance + +

Table 5: Comparison of different UOM architectures

In our implementation approach, we use the local copy architecture combined with a decentralized repository. This provides a highly flexible system while catering for network traffic and performance. Certainly, availability, reliability and security are challenges which need further discussion in this scenario.

6.2.4.2 Performance: what is desired, what is to be expected?

Performance will be a critical criterion in a real-time environment such as in-flight updates. After speaking to industry shareholders, it became clear that XML data with its tag overhead might be a problem in itself. An online connection to transform data "on the fly" seems to be out of the question for some applications.

It is considered beneficial to conduct a series of real-life benchmarks and surveys to obtain a better understanding of current performance, possible performance and required minimum performance.

⁸ If updates are managed.

⁹ If the source can be trusted, the transformation can be trusted.

6.2.4.3 Local versus remote access

Remote access raises the connectivity issue. It might be complicated to ensure that an application can, at any time, access a remote service via a network. Local services might not always be available and could be compromised by a third party.

The Local Transformation takes remote or local services out of the equation and replaces them with a local transformation plus a de-facto UOM standard.

6.2.4.4 Version Management

With the architecture proposed in section 6.2.3 on page 32, only the definition of a new UOM is stored in a centralized or decentralized repository. The actual implementation, on the other hand, remains under the control of the user of the data. This raises the question of how to push new versions of a UOM definition to the shareholders. This will need further discussion should the approach with separated definition and implementation be applied. One possibility would be to include a version number in the UOM attribute's value. A new version would be considered a new UOM all together which requires a new implementation. Different versions could co-exist.

6.2.4.5 Open vs. Secure

There may not be "one solution that fits all" for dealing with the distribution of UOM. Instead of either a very open and flexible **or** very secure system, a level-based implementation for UOM distribution, depending on the application environment could be considered. A participant could be certified for certain levels.

The levels proposed are:

Level 0 - Zero restrictions: new UOM definitions and implementations can be hosted locally, without a registration process.
Level 1 - Centralized repository for UOM definitions; new UOMs can only be added via a stringent verification process.
Level 2 - Only known/standard UOMs are shared; new UOMs are kept only locally (e.g. in a research institution); they are converted locally into the standard UOMs (using a conversion function hosted by the owner of the UOMs) before sharing the data.
Level 3 - Highest restriction: no new UOMs are allowed as long as "the shareholders" have not agreed; the set of UOMs forms a de-facto standard which is very secure and very fast, but also very inflexible.

6.3 Coordinate Reference System (CRS)

The following sections have been extracted from:

https://portal.opengeospatial.org/twiki/bin/view/OWS8/AviationWeatherCrs
OGC Web Coverage Service specification v 2.0 http://www.opengeospatial.org/standards/wcs
WCS Core change request CR https://portal.opengeospatial.org/files/?artifact_id=44308
Weather Exchange Information Model WXXM http://www.eurocontrol.int/aim/public/standard_page/met_wie.html
Encoding Representative Weather Datasets https://portal.opengeospatial.org/files/?artifact_id=46115

6.3.1 Overview

The Coordinate Reference System (CRS) Domain Working Group develops strategies for encoding the earth coordinate reference systems and transformations between coordinate reference systems. The group has worked consistently on the joint OGC-ISO Document 19111 - Spatial Referencing by Coordinates.

The Aviation Thread of OWS-8 will explore ways to address the following two issues:

- How can a WCS client **request** a specific Coordinate Reference System (CRS) (including projection, projection parameters, datum, etc) when there is no existing EPSG (or other) code associated with the CRS? How can such CRSs be **encoded** in this case (well-known text, GML, etc)?
- Can a WCS 2.0 server formally advertise the capability to support **arbitrary** CRSs (as opposed to a fixed number of possible CRSs), as specified in the client query?

As a background, in the weather domain, the set of projected spaces of interest to clients is potentially infinite. For example, a data set available in a Lambert Conformal projection (with a certain projection origin and other parameterizations) may be requested by a client in Lambert Azimuthal Equal Area projection with a completely different origin and other parameterization. EPSG codes have been insufficient to describe the combinations of projections and projection parameters that the clients may require.

From the WCS server perspective, the requirement becomes that of supporting an infinite number of actual CRSs on-demand, and to be able to advertise such capability in their capabilities statement. Note the focus here is on solutions based on the WCS standard and not on the Web Processing Service (WPS), which could also be used to support custom CRS conversions.

6.3.2 Design Considerations

The proposed method for referencing CRSs is to use URL.

The issue here is that not all known standardized CRSs are URLified (not even all EPSG codes, not to speak of climate community 4D CRSs etc.). Task here seems to be to **collect, unify**, and **define** URLs.

The challenging task here is that the advanced functionality as offered, e.g., by WCS requires a **dynamic** axis combination into a new CRS. As these are generated on the fly, as a side effect of coverage processing, they cannot be predefined, hence a client cannot know them in advance. Further, the sheer combinatorial complexity prevents from enumerating them as URLs. So we need a mechanism to **transport** CRS definitions.

Specific core issues are:

Non-standard axis combination . By "non-standard" mainly EPSG is meant. Example: 4D data need a combination of x/y (EPSG!), z, and t (ISO 8601!) axes; x/t slices from such a 4D cube need to return a coverage having an x/t based CRS.
Parametric CRSs. Example: Polar stereographic CRSs can have a reference angle of 0 (Greenwich) or any other angle.
"Abstract" axes: axes having no spatio-temporal semantics, such as "extra" time axes, pressure, products offered, etc.

6.3.3 Deployment

Following the evaluation of different approaches, the following set of work items has been suggested for the deployment:

- 1. WCS Core change request CR: adding a CRS GetCoverage request parameter and provision of CRSs supported in the Capabilities. The Change Request can be found at: https://portal.opengeospatial.org/files/?artifact_id=44308
- 2. Complete replacement of 07-092r3 through the creation of an OGC-NA Name Type Specification (NTS) for predefined, combined, and parameterized CRSs to augment the /def/ NTS (which defines http URIs for standard CRS).
- 3. Devise AUTO CRS definitions.
- 4. Specification of CRS registry service (cf. WCTS).
- 5. Change request CR to GML: EnvelopeWithCRSType (similar to EnvelopeWithTimePeriodType).

6.3.4 Issues and Recommendations

Aaron Braeckel has raise	ed the issue of Client/server differentiation:	
	ts request a specific CRS (including projection, projection m, etc.) where there is no existing EPSG (or other) code that	
☐ How would serve	ers formally advertise the capability to produce arbitrary CRSs?	
Other issues are:		
Issue 1: How to represen	nt ad-hoc combined CRSs in a request capability document etc.?	
and GML, the recommer combined, and paramete	iderations including the use of URNs, Well-Known Text, URLs, ndation is to establish a registry service resolving complete, rized CRS URLs. This service would return "flat", nonnitions per invocation (i.e., with good luck we can reuse GML as	
Issue 2: How to inform of	clients about CRS support?	
<u> </u>	eds to know in which CRS it can request coverage. To this end, ed to be provided by a server.	
Alternatives:		
☐ Alternative 1: ass part of the capabi	sociate CRSs with the service (ServiceMetadata) and deliver as lities.	
	sociate CRSs with individual coverages (ServiceParameters) and a coverage description.	
As delivering information only in the service, not the coverage description saves volume, and since ServiceMetadata is simpler for the client to use, it seems that the use of ServiceMetadata is a better approach.		
6.4 Web Coverage S	Services (WCS)	
The following sections h	ave been extracted from:	
□ http://www.open	geospatial.org/standards/wcs	
□ https://portal.one	ngeospatial org/twiki/bin/view/OWS8/JacobsWCS	

WCS Core change request CR https://portal.opengeospatial.org/files/?artifact_id=44308
http://geobrain.laits.gmu.edu/ows8/aviationWCS.html
Encoding Representative Weather Datasets https://portal.opengeospatial.org/files/?artifact_id=46115

6.4.1 Overview

The OpenGIS® Web Coverage Service Interface Standard (WCS) defines a standard interface and operations that enables interoperable access to geospatial "coverages" [http://www.opengeospatial.org/ogc/glossary/c]. Coverage is a feature that associates positions within a bounded space (its spatiotemporal domain) to feature attribute values (its range). GIS coverages (including the special case of Earth images) are two- (and sometimes higher-) dimensional metaphors for phenomena found on or near a portion of the Earth's surface. A coverage can consist of a set of features or Feature Collections. Earth images are seen as Grid Coverages that contain features whose geometries are of the type "set of cells" or "set of pixels" (surfaces).

The term "grid coverages" typically refers to content such as satellite images, digital aerial photos, digital elevation data, and other phenomena represented by values at each measurement point.

Radar data is sometimes represented in more than 4D representation, such as when multiple radars make observations at the same physical point. The requirement is to recommend ways for representing such 5D data as a WCS coverage.

The analysis of the problem statement concluded that the issue is entirely one of encoding and extending the WCS specification to include governance over content data is significantly outside the scope of the specification.

6.4.2 Operations

The web coverage service supports the following operations:

WCS GetCapabilities
WCS DescribeCoverage
WCS GetCoverage
WCPS ProcessCoverages

Data sets (both pre-existing ones and those specific to OWS-8, which will be announced upon availability) are accessible on all service endpoints simultaneously. This means, among other things, that a "GetCapabilities" for WCS returns information pertinent not only to a WCS "GetCoverage" request, but also to WCPS "ProcessCoverages" and a WPS "Execute". Supported protocols are GET/KVP and XML/POST for WCS; XML/POST for WCPS; and GET/KVP for WPS.

6.4.2.1 GetCapabilities

```
service endpoint: http://212.201.49.173:8080/earthlook-ras
<?xml version="1.0" encoding="UTF-8"?>
<wcs:GetCapabilities xmlns:xsi="http://www.w3.org/2001/XMLSchema-instance"
xmlns:ows="http://www.opengis.net/ows/2.0"
xmlns:wcs="http://www.opengis.net/wcs/2.0"
xsi:schemaLocation="http://www.opengis.net/wcs/2.0 ../../wcsAll.xsd" service="WCS">
<ows:AcceptVersions>
<ows:Version>2.00</ows:Version>
</ows:AcceptVersions>
</wcs:GetCapabilities>
```

6.4.2.2 DescribeCoverage

```
<?xml version="1.0" encoding="UTF-8"?>
<wcs:DescribeCoverage xmlns:xsi="http://www.w3.org/2001/XMLSchema-instance"
   xmlns:wcs="http://www.opengis.net/wcs/2.0"
   xmlns:gml="http://www.opengis.net/gml/3.2"
   xsi:schemaLocation="http://www.opengis.net/wcs/2.0 ../../wcsAll.xsd"
   service="WCS" version="2.0.0">
   <wcs:CoverageId>climate_clouds</wcs:CoverageId>
</wcs:DescribeCoverage>
```

6.4.2.3 GetCoverage 2D

```
<?xml version="1.0" encoding="UTF-8"?>
<wcs:GetCoverage xmlns:wcs="http://www.opengis.net/wcs/2.0"</pre>
  xmlns:gml="http://www.opengis.net/gml/3.2"
  xmlns:xsi="http://www.w3.org/2001/XMLSchema-instance"
  xsi:schemaLocation="http://www.opengis.net/wcs/2.0 ../../wcsAll.xsd"
  service="WCS" version="2.0.0">
  <wcs:CoverageId>NIR</wcs:CoverageId>
  <wcs:DimensionTrim>
    <wcs:Dimension>x</wcs:Dimension>
    <wcs:TrimLow>20</wcs:TrimLow>
    <wcs:TrimHigh>29</wcs:TrimHigh>
  </wcs:DimensionTrim>
  <wcs:DimensionSlice>
    <wcs:Dimension>v</wcs:Dimension>
    <wcs:SlicePoint>1</wcs:SlicePoint>
  </wcs:DimensionSlice>
</wcs:GetCoverage>
```

6.4.2.4 GetCoverage 3D

```
<?xml version="1.0" encoding="UTF-8"?>
<wcs:GetCoverage xmlns:wcs="http://www.opengis.net/wcs/2.0"
xmlns:gml="http://www.opengis.net/gml/3.2"</pre>
```

```
xmlns:xsi="http://www.w3.org/2001/XMLSchema-instance"
 xsi:schemaLocation="http://www.opengis.net/wcs/2.0 ../../wcsAll.xsd"
 service="WCS" version="2.0.0">
  <wcs:CoverageId>climate_clouds</wcs:CoverageId>
  <wcs:DimensionTrim>
    <wcs:Dimension>x</wcs:Dimension>
    <wcs:TrimLow>20</wcs:TrimLow>
    <wcs:TrimHigh>29</wcs:TrimHigh>
  </wcs:DimensionTrim>
  <wcs:DimensionTrim>
    <wcs:Dimension>y</wcs:Dimension>
    <wcs:TrimLow>20</wcs:TrimLow>
    <wcs:TrimHigh>29</wcs:TrimHigh>
  </wcs:DimensionTrim>
  <wcs:DimensionSlice>
    <wcs:Dimension>t</wcs:Dimension>
    <wcs:SlicePoint>3</wcs:SlicePoint>
  </wcs:DimensionSlice>
</wcs:GetCoverage>
```

6.4.3 CSISS-GMU Deployment

The following section reports the deployment from CSISS-GMU for serving NOAA GOES Wind products.

WCS supports the electronic retrieval of geospatial data as coverages which are digital geospatial information representing space/time-varying phenomena.

Implementation Version: 2.0.0 (OGC 09-110r3) Support protocol: HTTP GET (OGC 09-147r1)

NOAA GOES Wind products - High Density Satellite Derived Winds. Each record stores four fields: air_temperature, air_pressure, wind_direction and wind_speed.

Reference: http://www.ssd.noaa.gov/PS/WIND/

6.4.3.1 WCS deployed operations

6.4.3.2 GetCapabilities

The mandatory GetCapabilities operation allows WCS clients to retrieve service metadata and coverage brief description from a server. The response to a GetCapabilities request shall be an XML document containing service metadata about the server and the coverage information.

GetCapabilities request URL:

http://geobrain.laits.gmu.edu/ows8aviation/goeswindwcs?service=wcs&version=2.0.0&r equest=getcapabilities

6.4.3.3 DescribeCoverage

The client will need to issue a DescribeCoverage request to obtain a full description of one or more coverages available. The server responds to such a request with an XML document describing one or more coverages served by the WCS.

DescribeCoverage request URL:

http://geobrain.laits.gmu.edu/ows8aviation/goeswindwcs?service=wcs&version=2.0.0&request=describecoverage&coverageid=GOES-WEST-201110509Z:Cloud-Drift-Wind

6.4.3.4 GetCoverage

The GetCoverage operation allows the retrieval of coverages from a coverage offering. The WCS server processes a GetCoverage request and returns a response file to the client. For GOES Wind data, KML and WXXM format are supported. This WCS also supports the rangeSubset, where the client can select a range of interest by specifying its corresponding field name. If the rangeSubset parameter is not specified, all fields will be returned.

GetCoverage request URL 1 (Without rangesubset):

http://geobrain.laits.gmu.edu/ows8aviation/goeswindwcs?service=wcs&version=2.0.0&request=getcoverage&coverageid=GOES-WEST-201110509Z:Cloud-Drift-Wind&subset=Lat,http://www.opengis.net/def/crs/EPSG/0/4326(22,24)&subset=Lon,http://www.opengis.net/def/crs/EPSG/0/4326(-158,-156)&format=wxxm

GetCoverage request URL 2 (With rangesubset, select wind_speed field): http://geobrain.laits.gmu.edu/ows8aviation/goeswindwcs?service=wcs&version=2.0.0&r equest=getcoverage&coverageid=GOES-WEST-201110509Z:Cloud-Drift-Wind&subset=Lat,http://www.opengis.net/def/crs/EPSG/0/4326(22,24)&subset=Lon,http://www.opengis.net/def/crs/EPSG/0/4326(-158,-156)&format=wxxm&rangesubset=wind_speed

GetCoverage request URL 3 (KML output):

http://geobrain.laits.gmu.edu/ows8aviation/goeswindwcs?service=wcs&version=2.0.0&request=getcoverage&coverageid=GOES-WEST-201110509Z:Cloud-Drift-Wind&subset=Lat,http://www.opengis.net/def/crs/EPSG/0/4326(22,24)&subset=Lon,http://www.opengis.net/def/crs/EPSG/0/4326(-158,-156)&format=kml

6.4.4 Issues and Recommendation

WXXM ingest
WXXM output
Sample requests
Orchestration with data providers and consumers

6.4.5 Jacobs University | rasdaman GmbH WCS & WCPS & WPS Deployment

In the course of OWS-8, a series of multi-dimensional data sets of various origins has been imported into the PostgreSQL / rasdaman database. Datasets are accessible on all service endpoints, simultaneously. This means, among other things, that a "GetCapabilities" for WCS returns information pertinent not only to a WCS "GetCoverage" request, but also relevant to a WCPS "ProcessCoverages" and a WPS "Execute". Supported protocols are GET/KVP and XML/POST for WCS; XML/POST for WCPS; and GET/KVP for WPS.

Acknowledgement: Data import mostly has been accomplished by Michael Owonibi. Implementation in OWS-8 mainly has been done by Dimitar Misev.

6.4.5.1 By Scenario

WXXM (Aviation Thread):			
☐ Data:Temperature, u	wind, v wind	, geopotential	height

- ☐ Demo Queries:
 - Slicing (submit query): retrieve 2D data from a 5D temperature data by slicing along 3 dimensions
 - Absolute wind speed computation (submit query): absolute wind speed from vertical and horizontal wind components of a 5D data
 - See below for more WCPS demo sample queries

Amazon Drought (Observation Fusion Thread):

- □ Data: EVI, NDVI, Land Cover Classification, Quality Mask (pre-materialized) Rainfall(TRMM)
- □ Prematerialized Data: Reference Average Rainfall, NDVI, EVI from 2000 to 2009, Reference Standard Deviation of Rainfall, NDVI, EVI from 2000 to 2009, Mean Rainfall, EVI, NDVI for 2010 and 2005
- □ WCPS demo queries on the original data:
 - Average JAS NDVI for year 2000 (submit query): Derviation of the yearly average from the monthly average

```
for c in ( NDVI_AMAZON )
return
encode( (char)(((c[t(0)] + c[t(1)] + c[t(2)] ) / 3 ) / 40 ) , "png")
```

- ☐ WCPS demo queries on pre-materialized data:
 - Area experiencing drought in 2005 (submit query): Computed from mean rainfall 2005, reference mean rainfall and reference standard deviation of rainfall

```
for c in ( RAINFALL_2005_AMAZON ),
d in ( RAINFALL_REF_AVG_AMAZON ),
e in ( RAINFALL_REF_SD_AMAZON )
return
encode( (((c-d)/e)>(0)), "png")
```

- o computation and classification of the anomaly of the Amazon drought area
- o see below for sample WCPS queries.
- ☐ Oil Spill (Observation Fusion Thread):
 - o Data :Oil Spill Time Series, Coast Map
 - WCPS demo Queries :
 - Slicing
 - overall contamination computation
 - time diagram with summary data

6.4.5.2 By Dataset

Temperature_5D, Geopotential_height_5D, u_wind_5D, v_wind_5D

thread: aviation
bounding box Monterey Bay: Longitude(-122.53,-121.45), Latitude (36.24,37.06)
data origin: http://www.ral.ucar.edu/staff/braeckel/ows8/ruc-model/
data description: These are 5D with axis names modelTime, pressure, t, x, y and dimension [2,11,18,151,131].
service links: http://212.201.49.173:8080/ows8
sample WCPS query:
for c in (Temperature_5D) return encode((char)((c[t(0), modelTime(0), pressure(0)] - 240) * 4), "png")

□ sample WCPS-WPS GetKVP requests (retrieval of 2D data from 5D data by Slicing in along 3 dimensions): **Execute Temperature 5D Slicing** Execute u wind 5D Slicing Execute v_wind_5D Slicing □ sample WCS XML requests: <?xml version="1.0" encoding="UTF-8"?> <wcs:GetCoverage xmlns:wcs=http://www.opengis.net/wcs/2.0 xmlns:gml=http://www.opengis.net/gml/3.2 xmlns:xsi=http://www.w3.org/2001/XMLSchema-instance xsi:schemaLocation=http://www.opengis.net/wcs/2.0 ../../wcsAll.xsd service="WCS" version="2.0.0"> <wcs:CoverageId>u wind 5D</wcs:CoverageId> <wcs:DimensionTrim> <wcs:Dimension>x</wcs:Dimension> <wcs:TrimLow>100</wcs:TrimLow> <wcs:TrimHigh>109</wcs:TrimHigh> </wcs:DimensionTrim> <wcs:DimensionTrim> <wcs:Dimension>y</wcs:Dimension> <wcs:TrimLow>100</wcs:TrimLow> <wcs:TrimHigh>109</wcs:TrimHigh> </wcs:DimensionTrim> <wcs:DimensionSlice> <wcs:Dimension>t</wcs:Dimension> <wcs:SlicePoint>3</wcs:SlicePoint> </wcs:DimensionSlice> <wcs:DimensionSlice> <wcs:Dimension>pressure</wcs:Dimension> <wcs:SlicePoint>3</wcs:SlicePoint> </wcs:DimensionSlice> <wcs:DimensionSlice> <wcs:Dimension>modelTime</wcs:Dimension> <wcs:SlicePoint>1</wcs:SlicePoint> </wcs:DimensionSlice> </wcs:GetCoverage> □ sample WPS-WCPS PostXML request: <?xml version="1.0" encoding="UTF-8" standalone="yes"?> <wps:Execute service="WPS" version="1.0.0" xmlns:wps="http://www.opengis.net/wps/1.0.0"</pre> xmlns:ows="http://www.opengis.net/ows/1.1" xmlns:ogc="http://www.opengis.net/ogc" xmlns:xlink="http://www.w3.org/1999/xlink" xmlns:xsi="http://www.w3.org/2001/XMLSchemainstance" xsi:schemaLocation="http://www.opengis.net/wps/1.0.0

http://schemas.opengis.net/wps/1.0.0/wpsExecute_request.xsd">

```
<ows:Identifier>petascope.wps.n52.ProcessCoverages/ows:Identifier>
 <wps:DataInputs>
   <wps:Input>
     <ows:Identifier>Query</ows:Identifier>
      <wps:Data>
       <wps:ComplexData mimeType="text/plain">
       for c in (Temperature 5D)
       return encode( (char)((c[t(0), modelTime(0), pressure(0)] - 240) * 4), "png")
       </wps:ComplexData>
     </wps:Data>
   </wps:Input>
 </wps:DataInputs>
 <wps:ResponseForm>
   <wps:RawDataOutput mimeType="image/png">
      <ows:Identifier>CoverageList</ows:Identifier>
   </wps:RawDataOutput>
 </wps:ResponseForm>
</wps:Execute>
```

OIL SPILL MONTEREY BAY

```
□ data origin: ESRI
\Box data description: 3D (x, y, t) monthly rainfall data with geo-extents given as being
    between -91.4718 and -86.0068 longitude and 27.51694 and 30.19194 latitude
□ service links: kahlua.eecs.jacobs-university.de:8080/ows8
□ sample WCPS query:
   for cin(OIL_SPILL_MONTEREY_BAY)
   return
    encode( (char) (c[ t(0) ] * 60) , "png" )
□ sample WCPS-WPS GetKVP? requests : Get the Data on the first day of the oil
   spill
□ sample WCS request:
   <?xml version="1.0" encoding="UTF-8"?>
    <wcs:GetCoverage xmlns:wcs=http://www.opengis.net/wcs/2.0
       xmlns:gml=http://www.opengis.net/gml/3.2
       xmlns:xsi=http://www.w3.org/2001/XMLSchema-instance
       xsi:schemaLocation="http://www.opengis.net/wcs/2.0 ../../wcsAll.xsd"
      service="WCS" version="2.0.0">
      <wcs:CoverageId>OIL_SPILL_MONTEREY_BAY </wcs:CoverageId>
      <wcs:DimensionSlice>
       <wcs:Dimension>t</wcs:Dimension>
       <wcs:SlicePoint>0</wcs:SlicePoint>
```

```
</wcs:DimensionSlice>
</wcs:GetCoverage>
```

□ sample WPS-WCPS POST XML requests:

```
<?xml version="1.0" encoding="UTF-8" standalone="yes"?>
<wps:Execute service="WPS" version="1.0.0" xmlns:wps="http://www.opengis.net/wps/1.0.0"</pre>
xmlns:ows="http://www.opengis.net/ows/1.1" xmlns:ogc="http://www.opengis.net/ogc"
xmlns:xlink="http://www.w3.org/1999/xlink" xmlns:xsi="http://www.w3.org/2001/XMLSchema-
instance" xsi:schemaLocation="http://www.opengis.net/wps/1.0.0
http://schemas.opengis.net/wps/1.0.0/wpsExecute request.xsd">
  <ows:Identifier>petascope.wps.n52.ProcessCoverages/ows:Identifier>
  <wps:DataInputs>
    <wps:Input>
      <ows:Identifier>Query</ows:Identifier>
      <wps:Data>
        <wps:ComplexData mimeType="text/plain">
        for c in (OIL SPILL MONTEREY BAY)
        return encode((c[t(0)]), "png")
        </wps:ComplexData>
      </wps:Data>
    </wps:Input>
  </wps:DataInputs>
  <wps:ResponseForm>
    <wps:RawDataOutput mimeType="image/png">
      <ows:Identifier>CoverageList</ows:Identifier>
    </wps:RawDataOutput>
  </wps:ResponseForm>
</wps:Execute>
```

TRMM (Rainfall Data)

□ data origin: <a href="http://mirador.gsfc.nasa.gov/cgi-bin/mirador/presentNavigation.pl?tree=project&project=TRMM&dataGroup=Gridded&dataset=3B43:%20Monthly%200.25%20x%200.25%20degree%20merged%20TRMM%20and%20other%20sources%20estimates&version=006

□ data description: 3D (x, y, t) monthly rainfall data with geo-extents given as -50 - 50 degree latitude, and -180 - 180 degree longitude. More information on http://disc.sci.gsfc.nasa.gov/precipitation/documentation/TRMM_README/TR MM_3B43_readme.shtml. There is potential of using the data in Amazon drought scenario

□ service links: http://212.201.49.173:8080/ows8

□ sample WCPS query:

```
for c in (TRMM)
return
encode( c[ t(0) ] , "png" )
```

□ sample WCPS-WPS GetKVP request: "Get rainfall map over Amazon area in July, 2000":

 $\label{lem:http://212.201.49.173:8080/ows8/wps?service=WPS\&Version=1.0.0\&Request=Execute\&identifier=ProcessCoverages\&DataInputs=[WcpsAbstractSyntax=for%20c%20in%20(%20RAINFALL_TRMM_AMAZON)%20return%20encode(%20c[%20t(0)%20]%20%20,%20%22png%22%20)]$

□ sample WCS request:

```
<?xml version="1.0" encoding="UTF-8"?>
<wcs:GetCoverage xmlns:wcs="http://www.opengis.net/wcs/2.0"
   xmlns:gml="http://www.opengis.net/gml/3.2"
   xmlns:xsi="http://www.w3.org/2001/XMLSchema-instance"
   xsi:schemaLocation="http://www.opengis.net/wcs/2.0 ../../wcsAll.xsd" service="WCS"
version="2.0.0">
   <wcs:CoverageId>TRMM</wcs:CoverageId>
   <wcs:DimensionSlice>
   <wcs:Dimension>t</wcs:Dimension>
   <wcs:SlicePoint>0</wcs:SlicePoint>
   </wcs:DimensionSlice>
</wcs:GetCoverage></wcs:GetCoverage></wcs:DimensionSlice></wcs:GetCoverage></wcs:DimensionSlice></wcs:GetCoverage></wcs:DimensionSlice></wcs:DimensionSlice></wcs:GetCoverage></wcs:DimensionSlice></wcs:DimensionSlice></wcs:DimensionSlice></wcs:DimensionSlice></wcs:DimensionSlice></wcs:DimensionSlice></wcs:DimensionSlice></wcs:DimensionSlice></wcs:DimensionSlice></wcs:DimensionSlice></wcs:DimensionSlice></wcs:DimensionSlice></wcs:DimensionSlice></wcs:DimensionSlice></wcs:DimensionSlice></wcs:DimensionSlice></wcs:DimensionSlice></wcs:DimensionSlice></wcs:DimensionSlice></wcs:DimensionSlice></wcs:DimensionSlice></wcs:DimensionSlice></wcs:DimensionSlice></wcs:DimensionSlice></wcs:DimensionSlice></wcs:DimensionSlice></wcs:DimensionSlice></wcs:DimensionSlice></wcs:DimensionSlice></wcs:DimensionSlice></wcs:DimensionSlice></wcs:DimensionSlice></wcs:DimensionSlice></wcs:DimensionSlice></wcs:DimensionSlice></wcs:DimensionSlice></wcs:DimensionSlice></wcs:DimensionSlice></wcs:DimensionSlice></wcs:DimensionSlice></wcs:DimensionSlice></wcs:DimensionSlice></wcs:DimensionSlice></wcs:DimensionSlice></wcs:DimensionSlice></wcs:DimensionSlice></wcs:DimensionSlice></wcs:DimensionSlice></wcs:DimensionSlice></wcs:DimensionSlice></wcs:DimensionSlice></wcs:DimensionSlice></wcs:DimensionSlice></wcs:DimensionSlice></wcs:DimensionSlice></wcs:DimensionSlice></wcs:DimensionSlice></wcs:DimensionSlice></wcs:DimensionSlice></wcs:DimensionSlice></wcs:DimensionSlice></wcs:DimensionSlice></wcs:DimensionSlice></wcs:DimensionSlice></wcs:DimensionSlice></wcs:DimensionSlice></wcs:Dimens
```

□ sample WPS-WCPS POST XML requests:

```
<?xml version="1.0" encoding="UTF-8" standalone="yes"?>
<wps:Execute service="WPS" version="1.0.0" xmlns:wps="http://www.opengis.net/wps/1.0.0"</pre>
xmlns:ows="http://www.opengis.net/ows/1.1" xmlns:ogc="http://www.opengis.net/ogc"
xmlns:xlink="http://www.w3.org/1999/xlink" xmlns:xsi="http://www.w3.org/2001/XMLSchema-
instance" xsi:schemaLocation="http://www.opengis.net/wps/1.0.0
http://schemas.opengis.net/wps/1.0.0/wpsExecute request.xsd">
  <ows:Identifier>petascope.wps.n52.ProcessCoverages/ows:Identifier>
  <wps:DataInputs>
    <wps:Input>
      <ows:Identifier>Query</ows:Identifier>
      <wps:Data>
        <wps:ComplexData mimeType="text/plain">
        for c in (TRMM)
        return encode( c[t(0)], "png")
        </wps:ComplexData>
      </wps:Data>
    </wps:Input>
  </wps:DataInputs>
  <wps:ResponseForm>
    <wps:RawDataOutput mimeType="image/png">
      <ows:Identifier>CoverageList</ows:Identifier>
    </wps:RawDataOutput>
```

</wps:ResponseForm> </wps:Execute>

$NDVI_AMAZON, EVI_AMAZON, VI_Quality_AMAZON$

data origin: ftp://e4ftl01.cr.usgs.gov/MOLT/MOD13A2.005/
data description: $3D(x, y, t)$ data with a 16-day temporal resolution. Only data for July, August and September from $2000-2010$ will be used in the Amazon drought use case scenario.
service links: kahlua.eecs.jacobs-university.de:8080/ows8
sample WCPS request:
for c in (NDVI_AMAZON) return encode(c[t(0)] , "png")
sample WCPS-WPS Get KVP requests: "Get the NDVI over Amazon area in July, 2000":
http://212.201.49.173:8080/ows8/wps?service=WPS&Version=1.0.0&Request=Execute&identifier=ProcessCoverages&DataInputs=[WcpsAbstractSyntax=for%20c%20in%20(%20NDVI_AMAZON)%20return%20encode(%20c[%20t(0)%20]%20%20,%20%22png%22%20)]
,
sample WCS requests:
<pre>sample WCS requests: <?xml version="1.0" encoding="UTF-8"?> <wcs:getcoverage service="WCS" version="2.0.0" xmlns:gml="http://www.opengis.net/gml/3.2" xmlns:wcs="http://www.opengis.net/wcs/2.0" xmlns:xsi="http://www.w3.org/2001/XMLSchema-instance" xsi:schemalocation="http://www.opengis.net/wcs/2.0//wcsAll.xsd"> <wcs:coverageid>NDVI_AMAZON</wcs:coverageid> <wcs:dimensionslice> <wcs:dimension>t</wcs:dimension> </wcs:dimensionslice></wcs:getcoverage></pre>
<pre>sample WCS requests: <?xml version="1.0" encoding="UTF-8"?> <wcs:getcoverage service="WCS" version="2.0.0" xmlns:gml="http://www.opengis.net/gml/3.2" xmlns:wcs="http://www.opengis.net/wcs/2.0" xmlns:xsi="http://www.w3.org/2001/XMLSchema-instance" xsi:schemalocation="http://www.opengis.net/wcs/2.0//wcsAll.xsd"> <wcs:coverageid>NDVI_AMAZON</wcs:coverageid> <wcs:dimensionslice> <wcs:dimension>t</wcs:dimension> <wcs:slicepoint>0</wcs:slicepoint> </wcs:dimensionslice> </wcs:getcoverage></pre>

```
    □ service links: http://212.201.49.173:8080/ows8
    □ sample WCPS request:
    for c in ( radar_base_reflectivity )
        return
        encode( c[ t(0) ] , "png" )
    □ sample WCS request:
```

```
<?xml version="1.0" encoding="UTF-8"?>
  <wcs:GetCoverage xmlns:wcs="http://www.opengis.net/wcs/2.0"
  xmlns:gml="http://www.opengis.net/gml/3.2"
  xmlns:xsi="http://www.w3.org/2001/XMLSchema-instance"
  xsi:schemaLocation="http://www.opengis.net/wcs/2.0 ../../wcsAll.xsd" service="WCS"
version="2.0.0">
    <wcs:CoverageId> radar_base_reflectivity</wcs:CoverageId>
    <wcs:DimensionSlice>
  <wcs:Dimension>t</wcs:Dimension>
  </wcs:BlicePoint>0</wcs:SlicePoint>
  </wcs:GetCoverage></wcs:GetCoverage>
```

□ sample WPS-WCPS requests (execute here):

```
<?xml version="1.0" encoding="UTF-8" standalone="yes"?>
<wps:Execute service="WPS" version="1.0.0" xmlns:wps="http://www.opengis.net/wps/1.0.0"</pre>
xmlns:ows="http://www.opengis.net/ows/1.1" xmlns:ogc="http://www.opengis.net/ogc"
xmlns:xlink="http://www.w3.org/1999/xlink" xmlns:xsi="http://www.w3.org/2001/XMLSchema-
instance" xsi:schemaLocation="http://www.opengis.net/wps/1.0.0
http://schemas.opengis.net/wps/1.0.0/wpsExecute request.xsd">
  <ows:Identifier>petascope.wps.n52.ProcessCoverages/ows:Identifier>
  <wps:DataInputs>
    <wps:Input>
      <ows:Identifier>Query</ows:Identifier>
      <wps:Data>
        <wps:ComplexData mimeType="text/plain">
        for c in ( radar_base_reflectivity )
        return encode( c[t(0)], "png")
        </wps:ComplexData>
      </wps:Data>
    </wps:Input>
  </wps:DataInputs>
  <wps:ResponseForm>
    <wps:RawDataOutput mimeType="image/png">
       <ows:Identifier>CoverageList</ows:Identifier>
    </wps:RawDataOutput>
  </wps:ResponseForm>
</wps:Execute>
```

6.4.6 By Service

WCS 2.0

```
□ service endpoint: http://212.201.49.173:8080/ows8
formats supported: GML (use WCPS or WPS below if other formats are required)
☐ GetCapabilities:
    <?xml version="1.0" encoding="UTF-8"?>
    <wcs:GetCapabilities xmlns:xsi="http://www.w3.org/2001/XMLSchema-instance"</pre>
      xmlns:ows="http://www.opengis.net/ows/2.0"
      xmlns:wcs="http://www.opengis.net/wcs/2.0"
      xsi:schemaLocation="http://www.opengis.net/wcs/2.0 ../../wcsAll.xsd" service="WCS">
      <ows:AcceptVersions>
        <ows:Version>2.0.0</ows:Version>
      </ows:AcceptVersions>
    </wcs:GetCapabilities>
☐ DescribeCoverage:
    <?xml version="1.0" encoding="UTF-8"?>
    <wcs:DescribeCoverage xmlns:xsi="http://www.w3.org/2001/XMLSchema-instance"</pre>
      xmlns:wcs="http://www.opengis.net/wcs/2.0"
      xmlns:gml="http://www.opengis.net/gml/3.2"
      xsi:schemaLocation="http://www.opengis.net/wcs/2.0 ../../wcsAll.xsd"
      service="WCS" version="2.0.0">
      <wcs:CoverageId>TRMM</wcs:CoverageId>
    </wcs:DescribeCoverage>
☐ GetCoverage 2D:
    <?xml version="1.0" encoding="UTF-8"?>
    <wcs:GetCoverage xmlns:wcs="http://www.opengis.net/wcs/2.0"</pre>
      xmlns:gml="http://www.opengis.net/gml/3.2"
      xmlns:xsi="http://www.w3.org/2001/XMLSchema-instance"
      xsi:schemaLocation="http://www.opengis.net/wcs/2.0 ../../wcsAll.xsd"
      service="WCS" version="2.0.0">
      <wcs:CoverageId>LAND_USE_AMAZON</wcs:CoverageId>
```

<wcs:DimensionTrim>

</wcs:DimensionTrim> <wcs:DimensionSlice>

<wcs:Dimension>x</wcs:Dimension> <wcs:TrimLow>20</wcs:TrimLow> <wcs:TrimHigh>29</wcs:TrimHigh>

<wcs:Dimension>y</wcs:Dimension>

```
<wcs:SlicePoint>1</wcs:SlicePoint>
</wcs:DimensionSlice>
</wcs:GetCoverage>
```

☐ GetCoverage 3D:

```
<?xml version="1.0" encoding="UTF-8"?>
<wcs:GetCoverage xmlns:wcs="http://www.opengis.net/wcs/2.0"</pre>
  xmlns:gml="http://www.opengis.net/gml/3.2"
  xmlns:xsi="http://www.w3.org/2001/XMLSchema-instance"
  xsi:schemaLocation="http://www.opengis.net/wcs/2.0 ../../wcsAll.xsd"
  service="WCS" version="2.0.0">
  <wcs:CoverageId>radar base reflectivity</wcs:CoverageId>
  <wcs:DimensionTrim>
    <wcs:Dimension>x</wcs:Dimension>
    <wcs:TrimLow>740</wcs:TrimLow>
    <wcs:TrimHigh>749</wcs:TrimHigh>
  </wcs:DimensionTrim>
  <wcs:DimensionTrim>
    <wcs:Dimension>y</wcs:Dimension>
    <wcs:TrimLow>880</wcs:TrimLow>
    <wcs:TrimHigh>889</wcs:TrimHigh>
  </wcs:DimensionTrim>
  <wcs:DimensionSlice>
    <wcs:Dimension>t</wcs:Dimension>
    <wcs:SlicePoint>3</wcs:SlicePoint>
  </wcs:DimensionSlice>
</wcs:GetCoverage>
```

WCPS 1.0

- □ service endpoint: http://212.201.49.173:8080/ows8
- ☐ formats supported: TIFF, BMP, JPEG, PNG, CSV, NetCDF?, HDF4, ...
- ☐ ProcessCoverages:

WPS 1.0

	service endpoint: (currently, only GET KVP requests are available)
	formats supported: TIFF, BMP, JPEG, PNG, CSV, NetCDF?, HDF4,
	WPS GetCapabilities:
	http://212.201.49.173:8080/earthlook-ras/wps?service=WPS&Version=1.0.0&Request=GetCapabilities
	WPS DescribeProcess:
	http://212.201.49.173:8080/earthlook-ras/wps?service=WPS&Request=DescribeProcess&Version=1.0.0&Identifier=ProcessCoverages
	WPS Execute:
	http://212.201.49.173:8080/ows8/wps?service=WPS&Version=1.0.0&Request=Execute&identifier=ProcessCoverages&DataInputs=[WcpsAbstractSyntax=for c in (NDVI_AMAZON) return encode(c[t(0)] , "png")]